

6,000



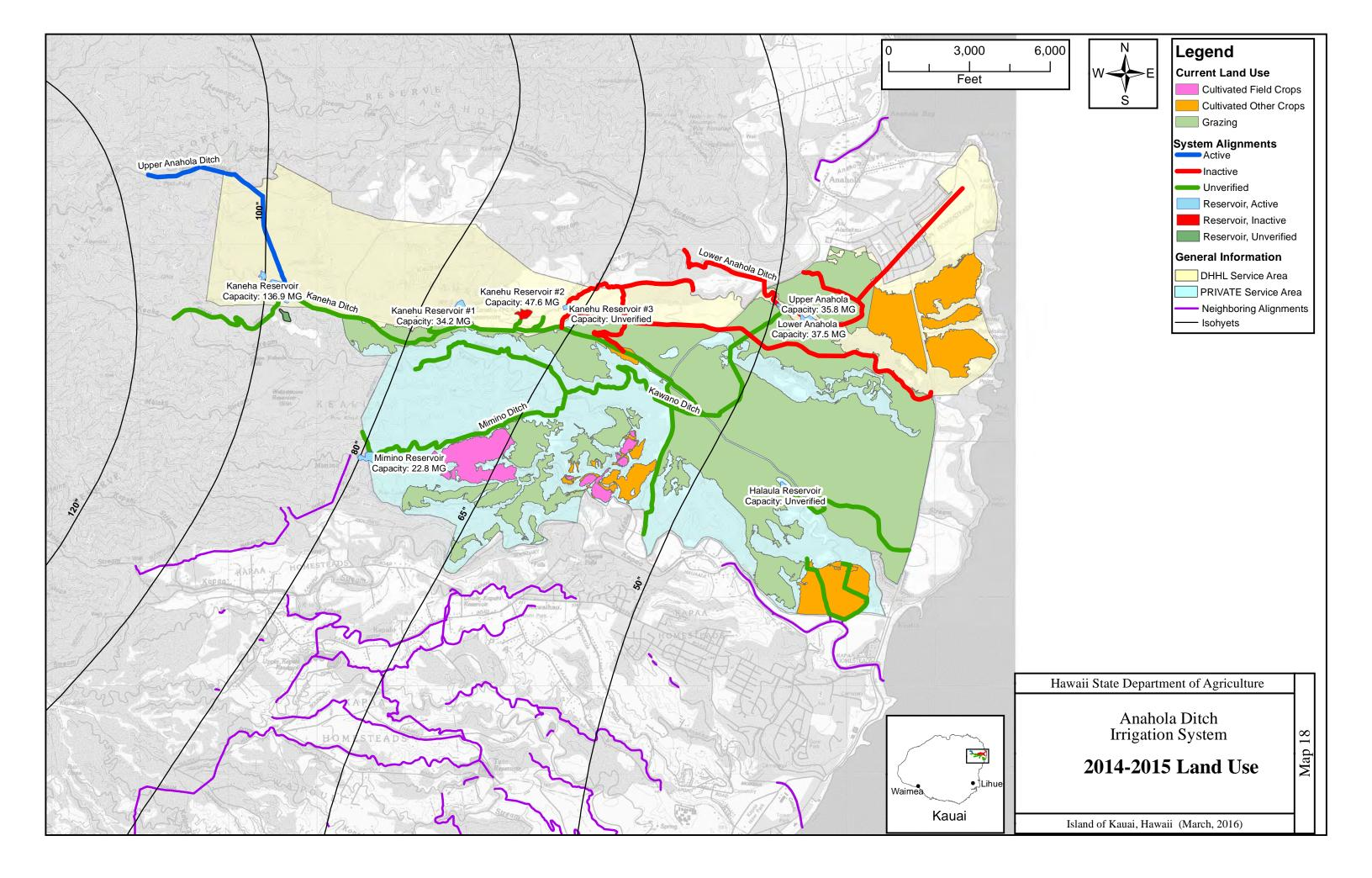
Legend **System Components** Canal, Active Canal, Inactive Canal, Unverified Ditch, Active Ditch, Inactive Ditch, Unverified Flume, Active Penstock, Active Penstock, Inactive Penstock, Unverified Pipeline, Active Pipeline, Inactive Pipeline, Unverified Siphon, Active ➡ Siphon, Inactive ⊨ Siphon, Unverified Tunnel, Active Tunnel, Inactive Tunnel, Unverified Utilized Stream Reservoir, Active Reservoir, Inactive Reservoir, Unverified Regulated Dam 😣 Removed Dam Rump, Active Spring, Active • Spring, Inactive A Stream Diversion, Active **A** Stream Diversion, Inactive Well, Active Well, Inactive O Unverified Intake DHHL Service Area PRIVATE Service Area - Neighboring Alignments ----- Isohyets

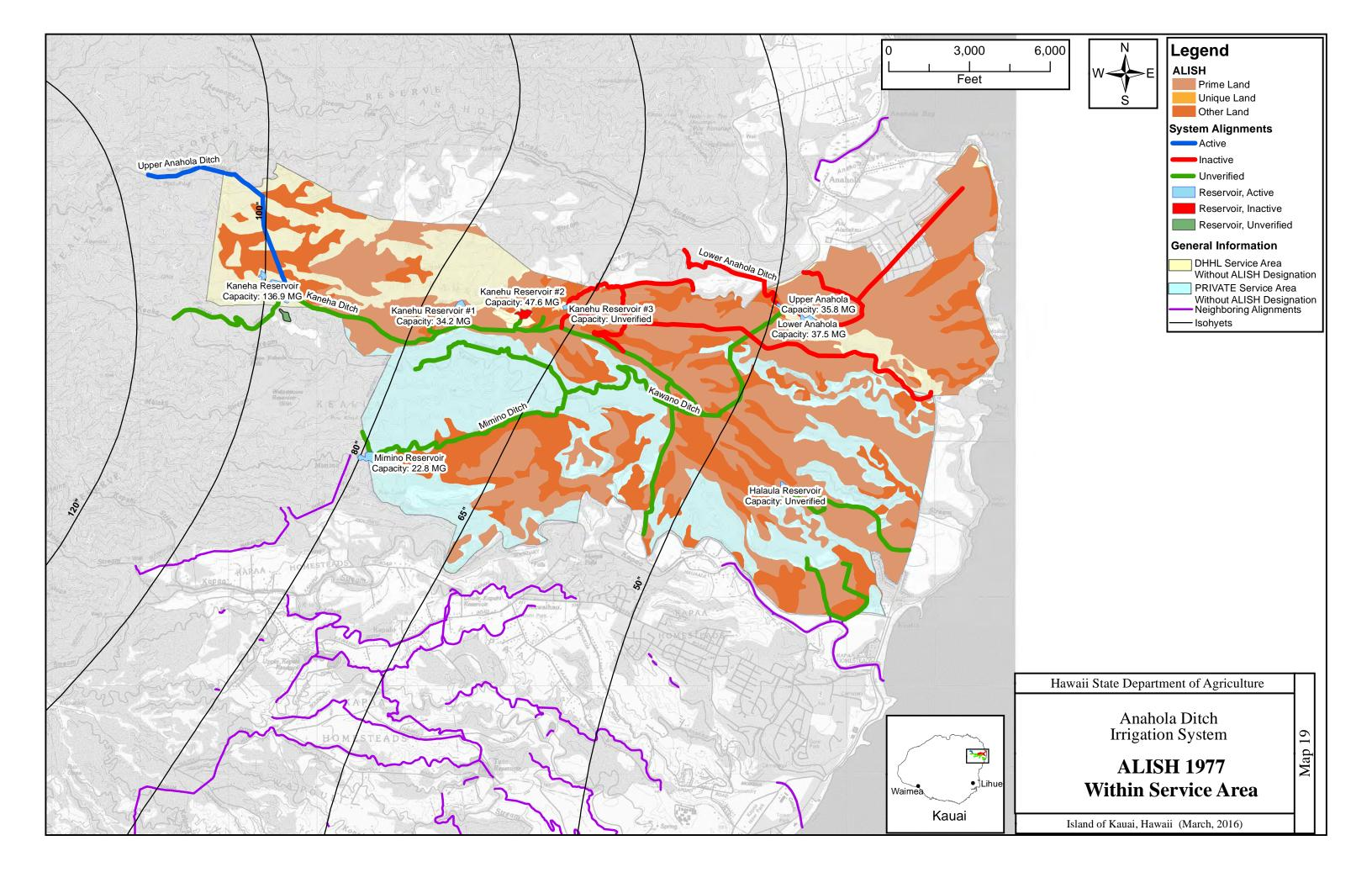
Hawaii State Department of Agriculture

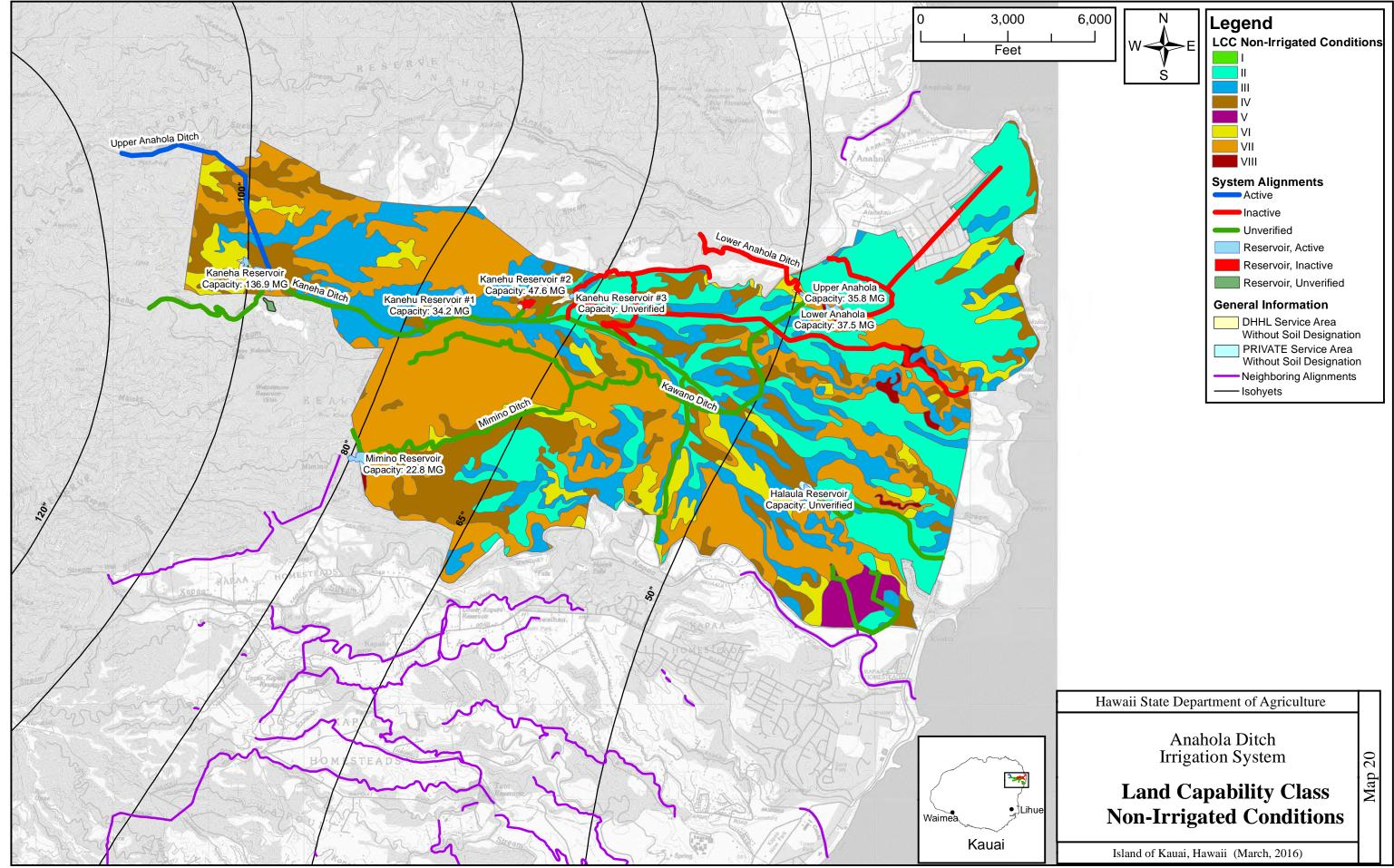
Anahola Ditch Irrigation System

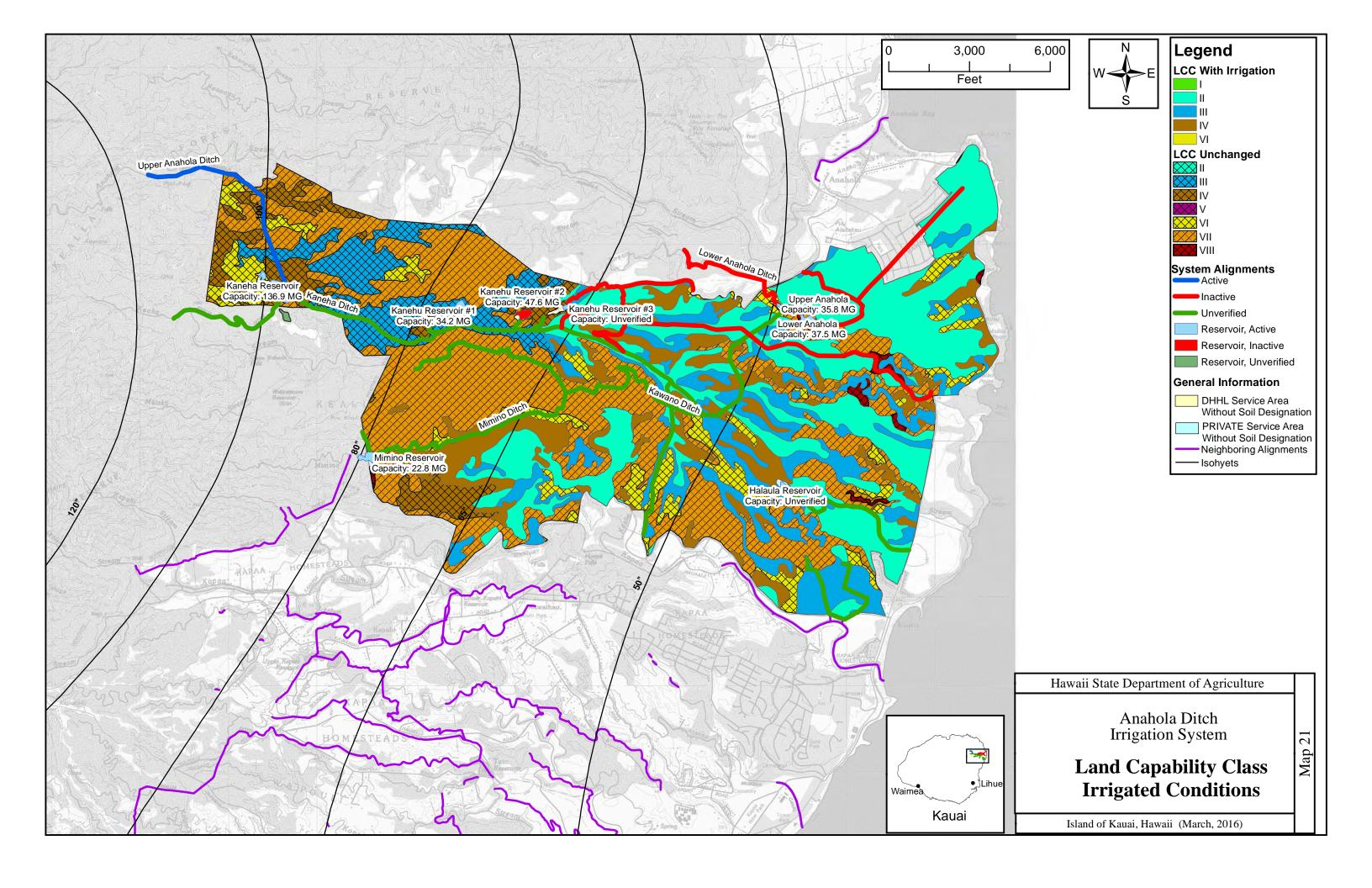
Alignments and System Components Map

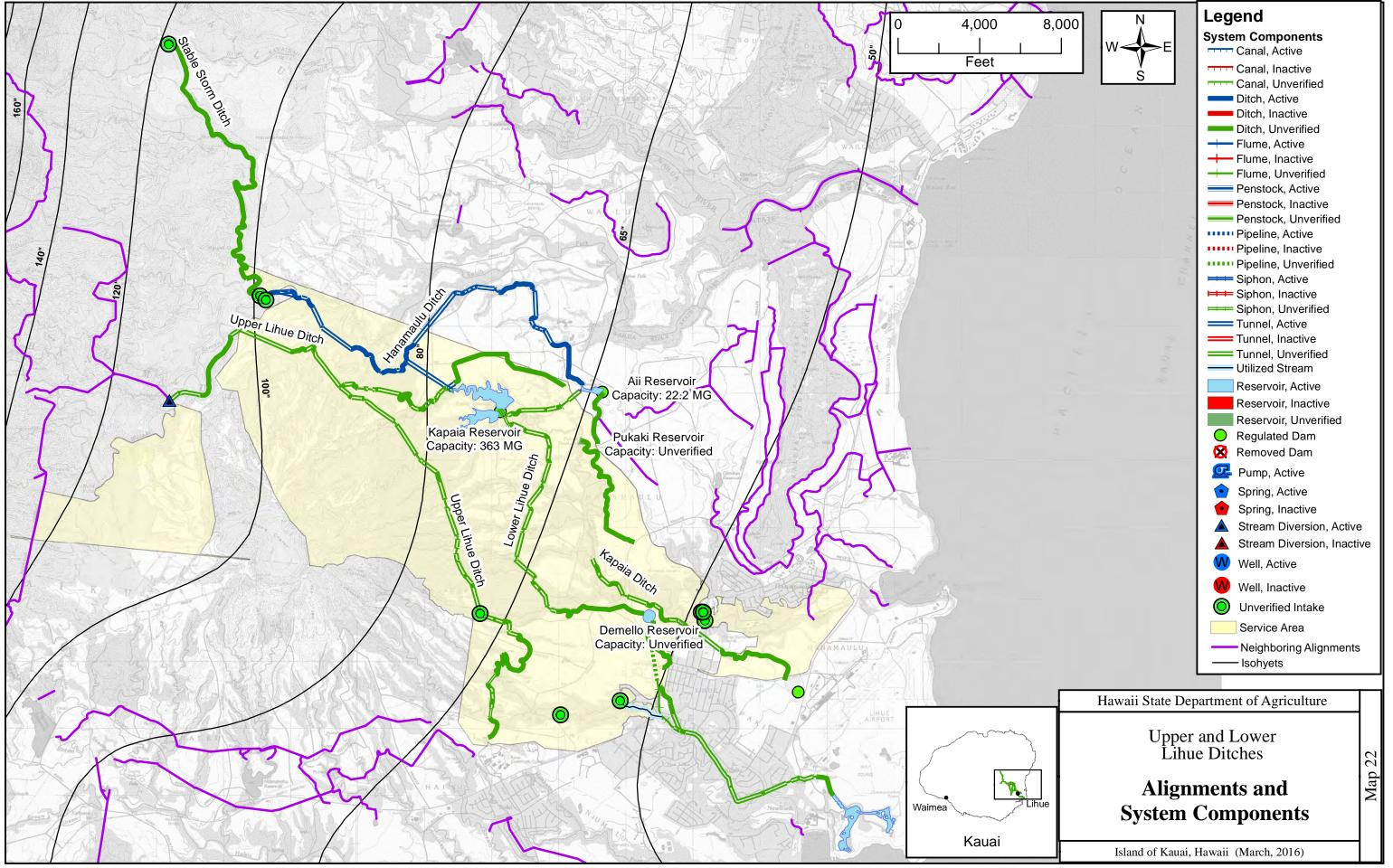
Island of Kauai, Hawaii (March, 2016)

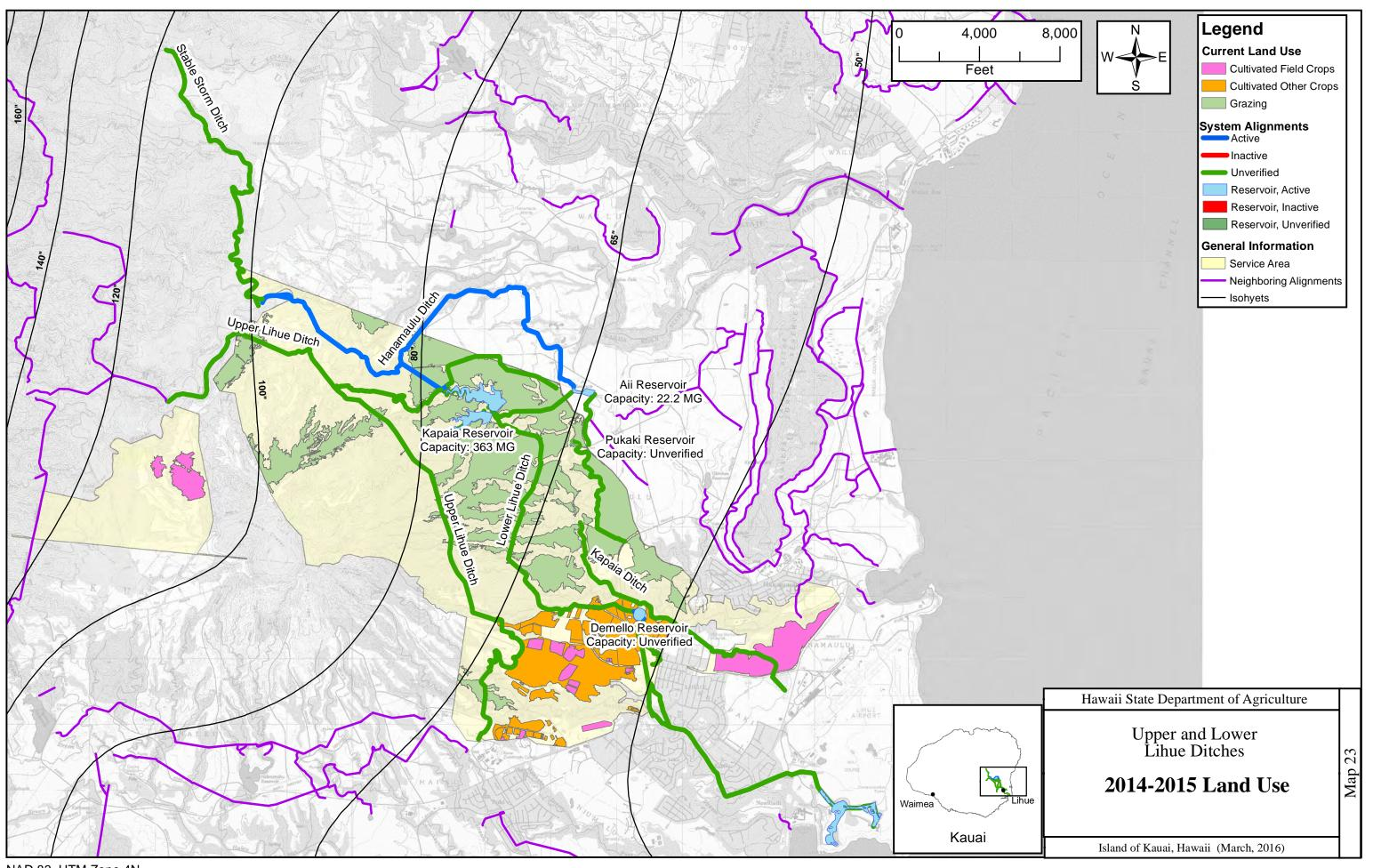


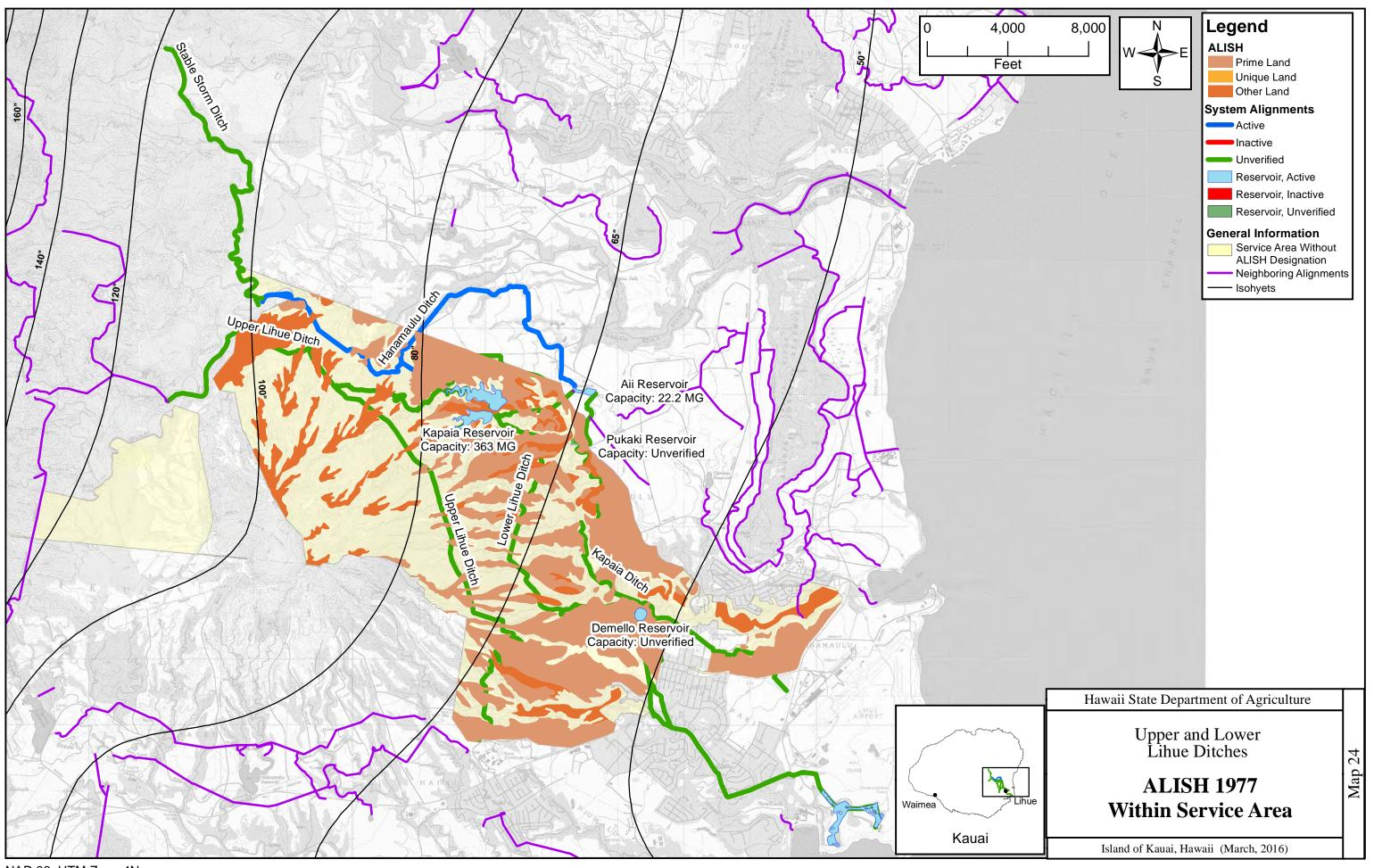


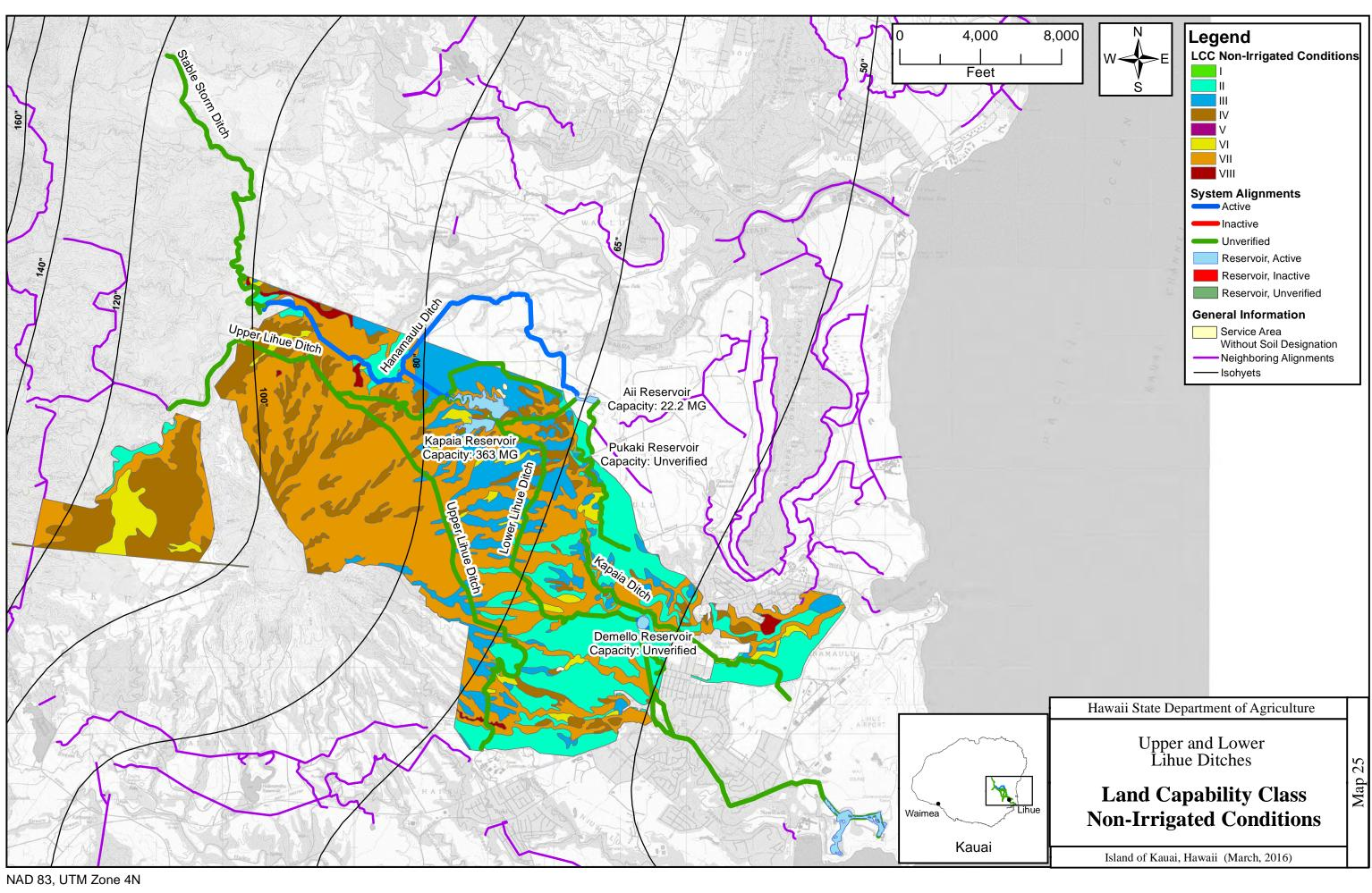


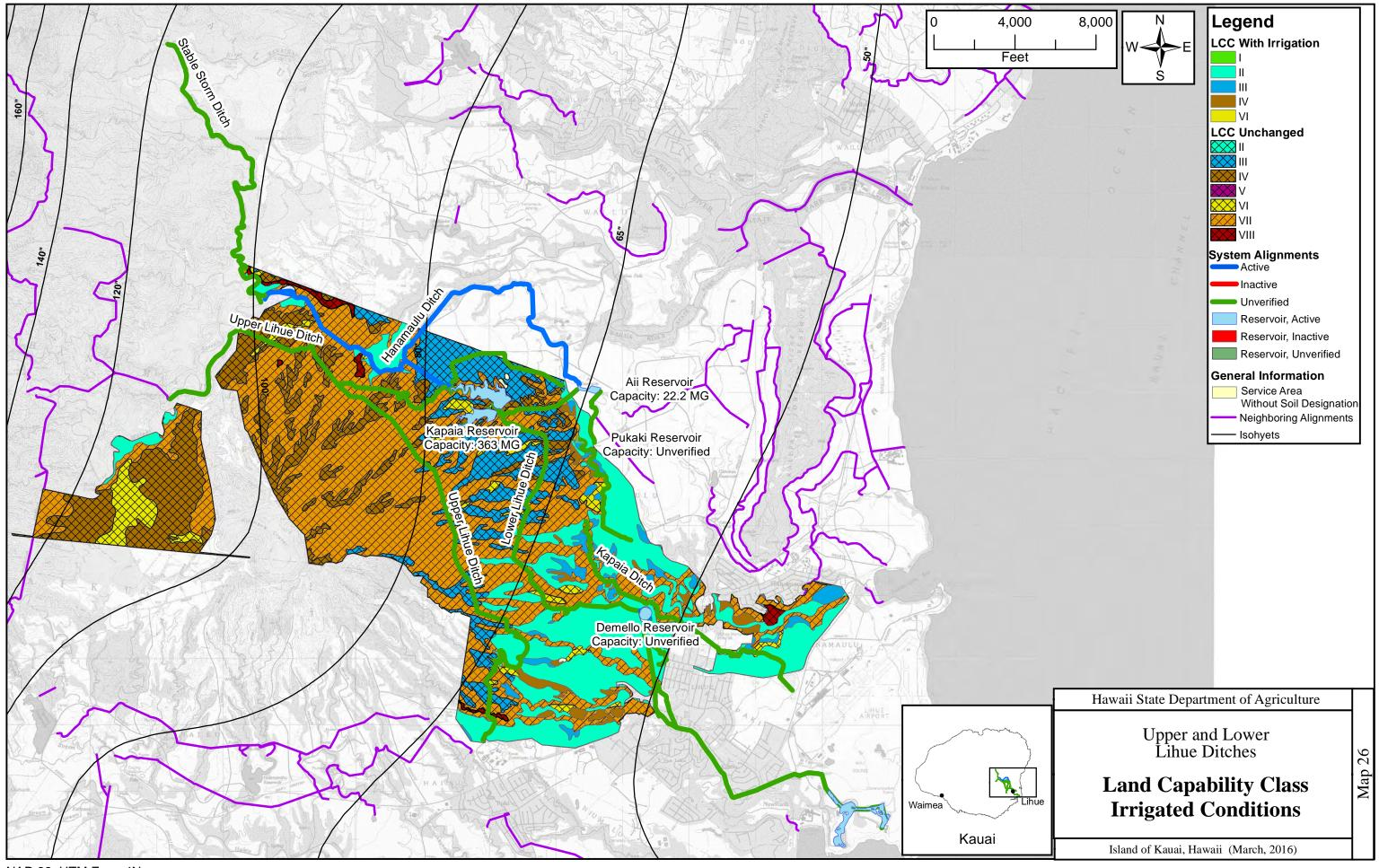




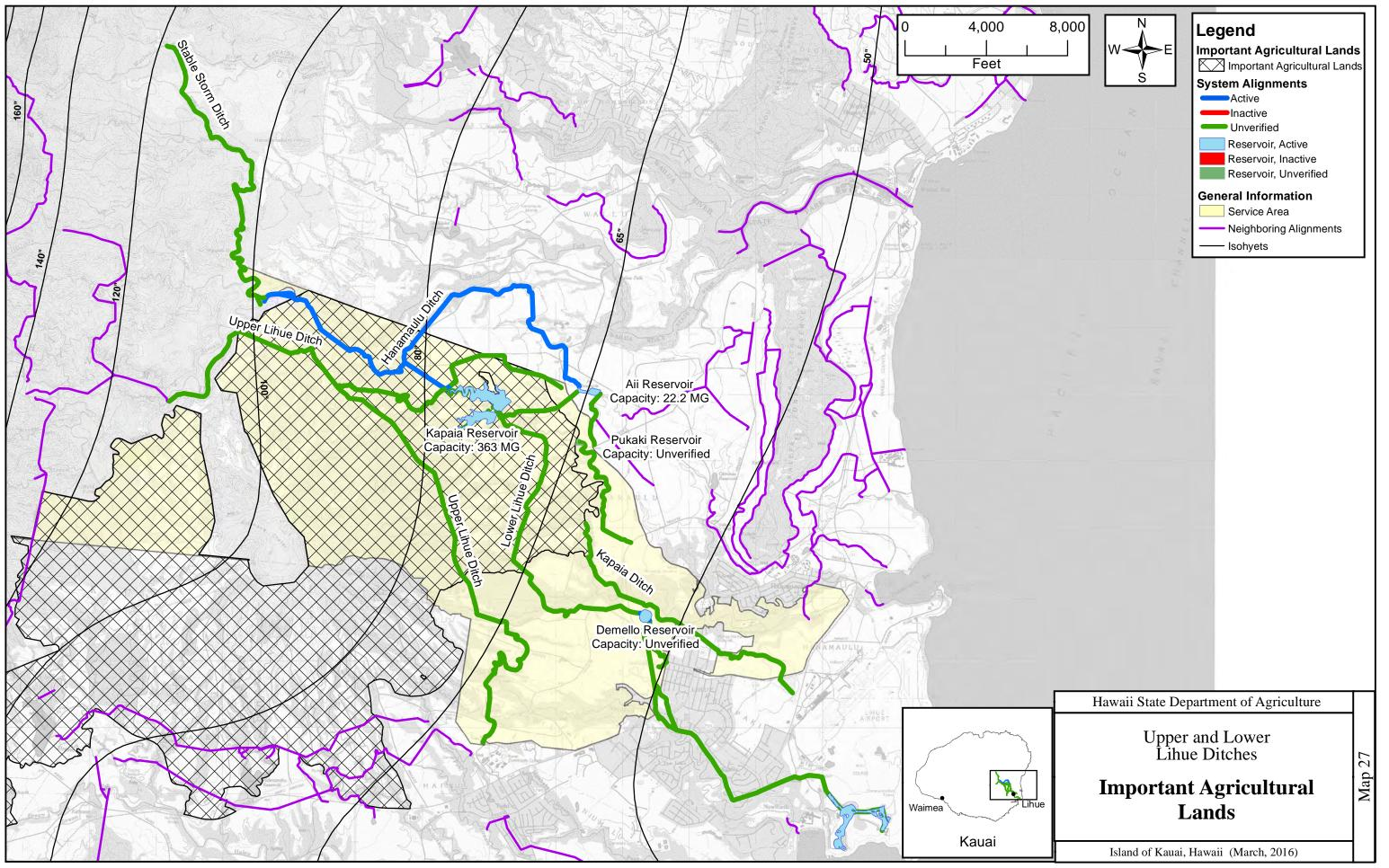




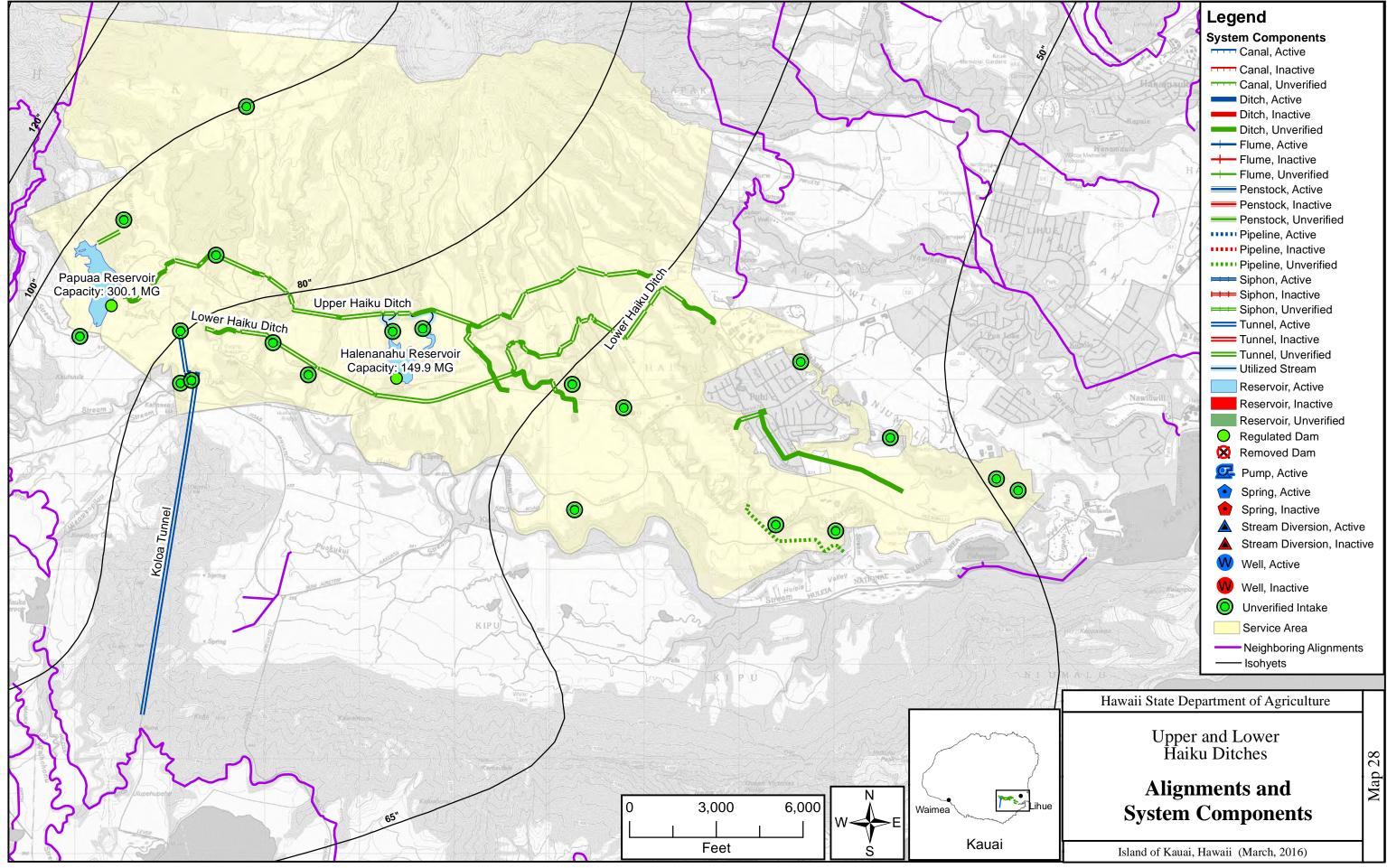




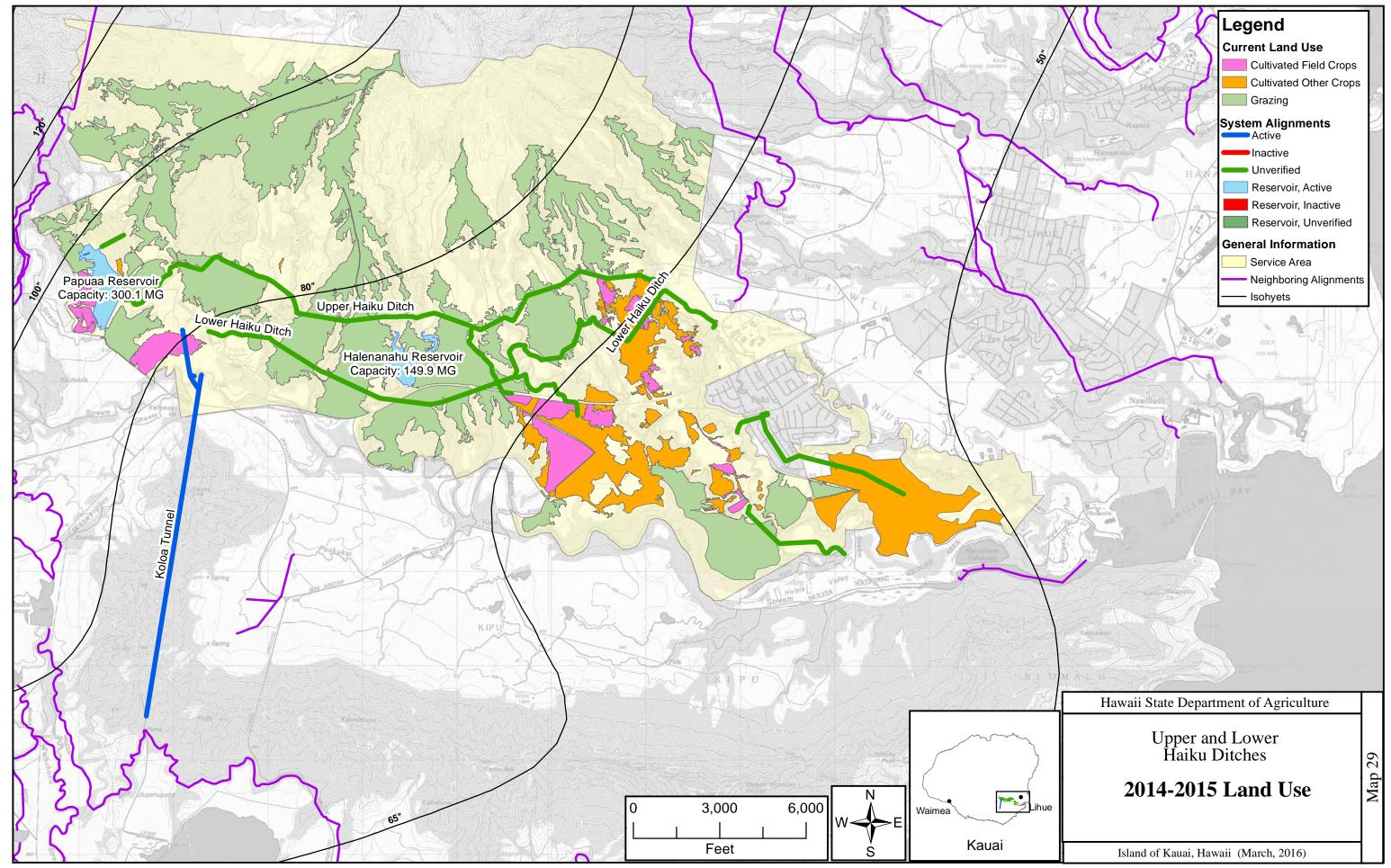
NAD 83, UTM Zone 4N

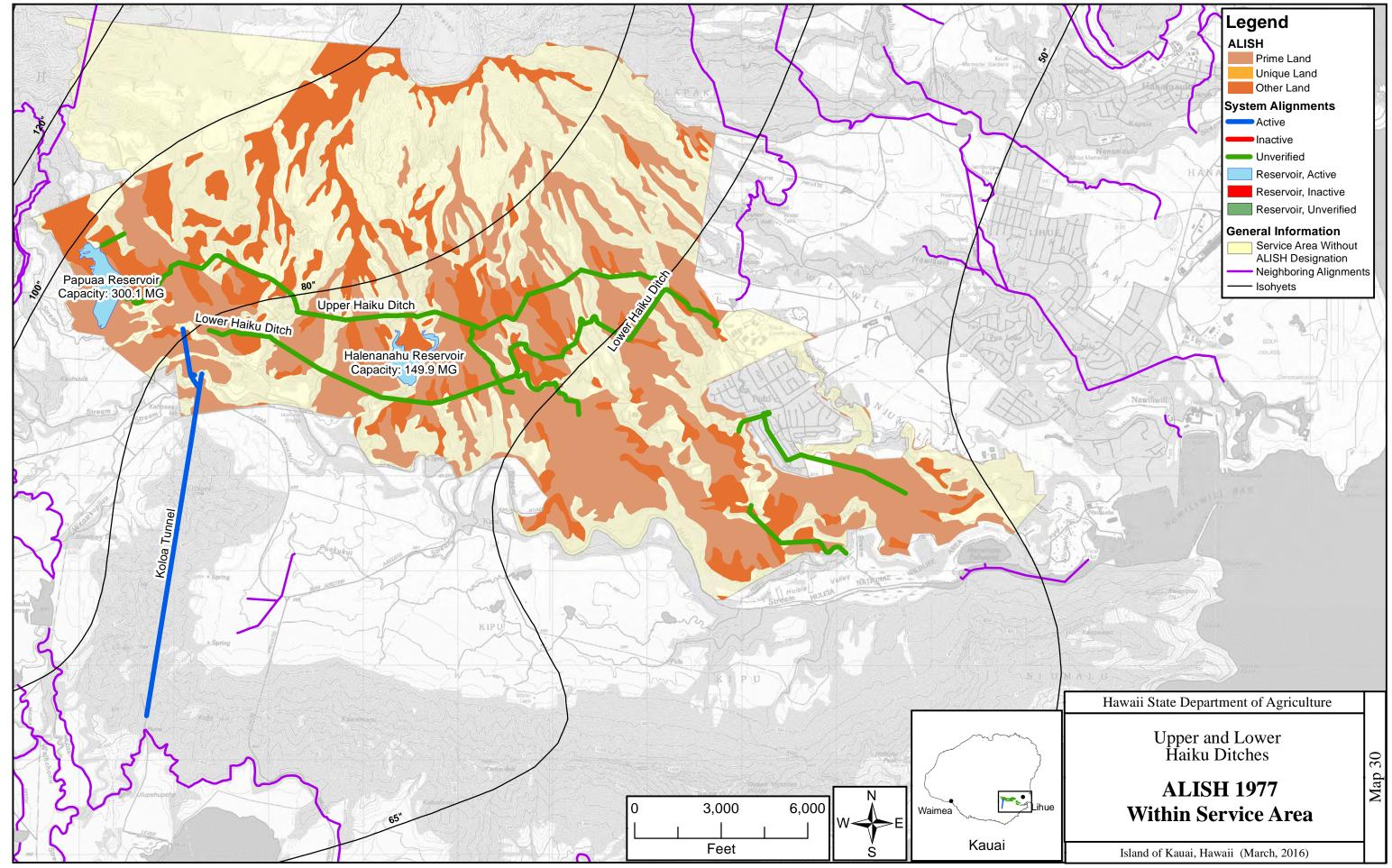


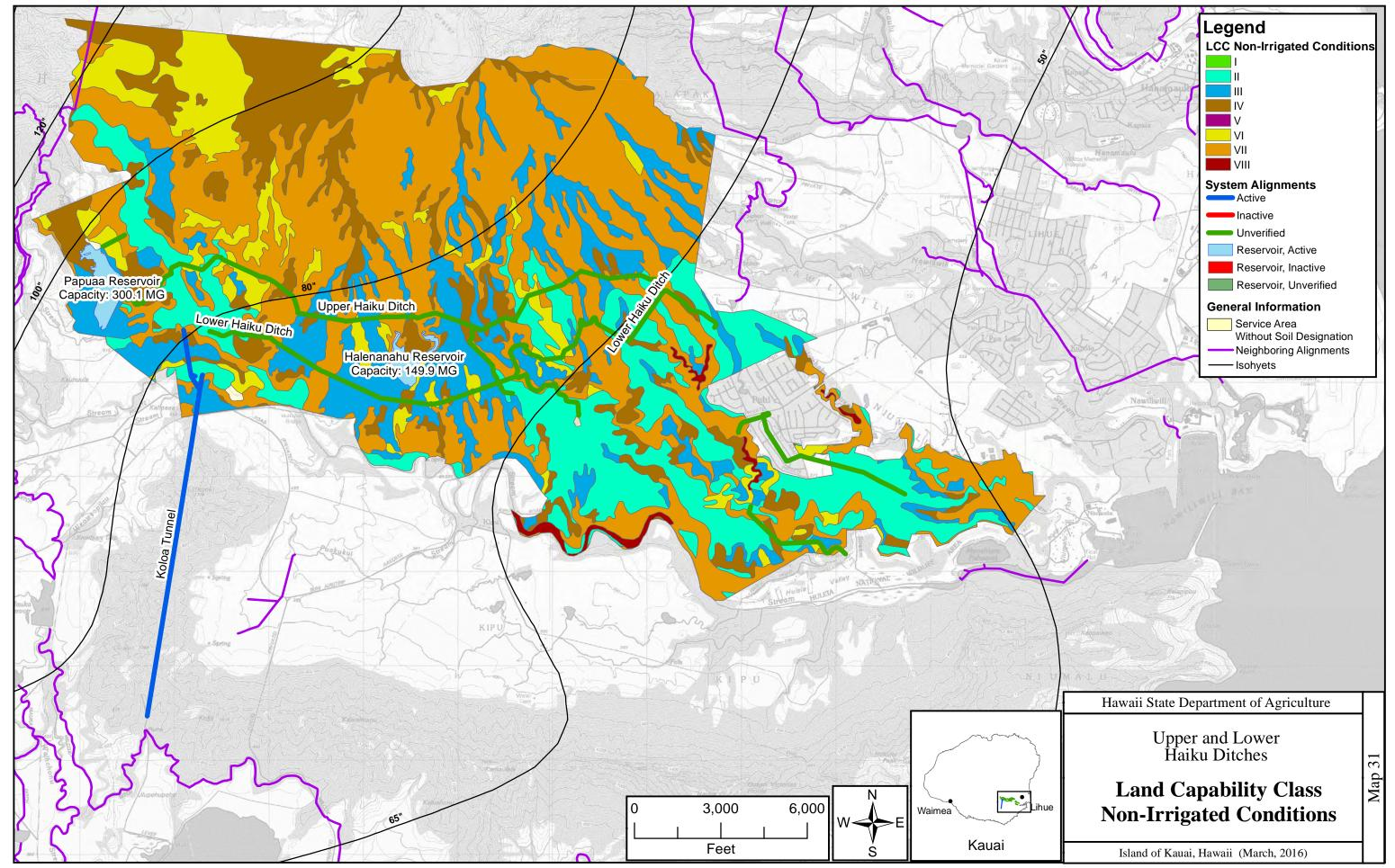
NAD 83, UTM Zone 4N

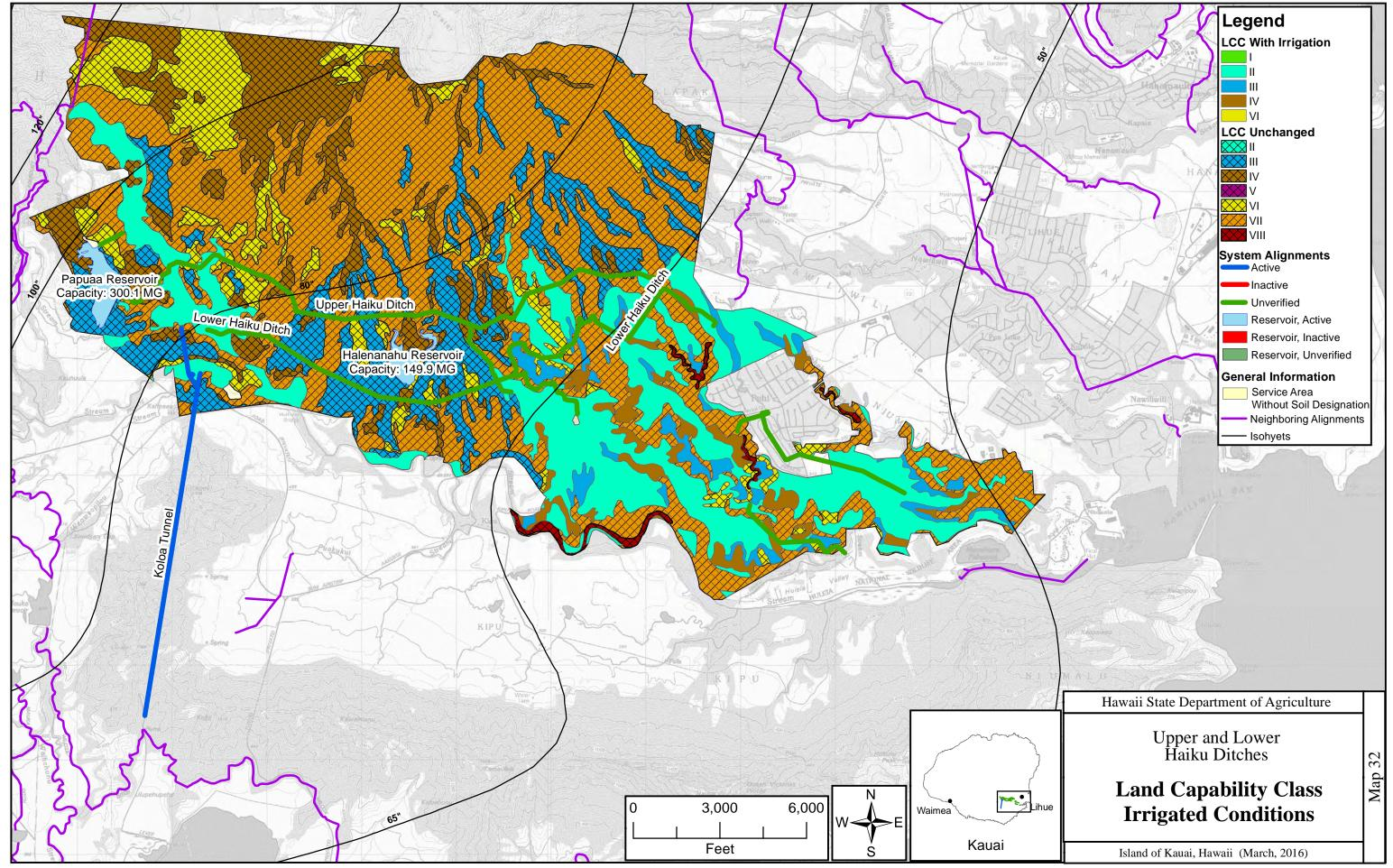


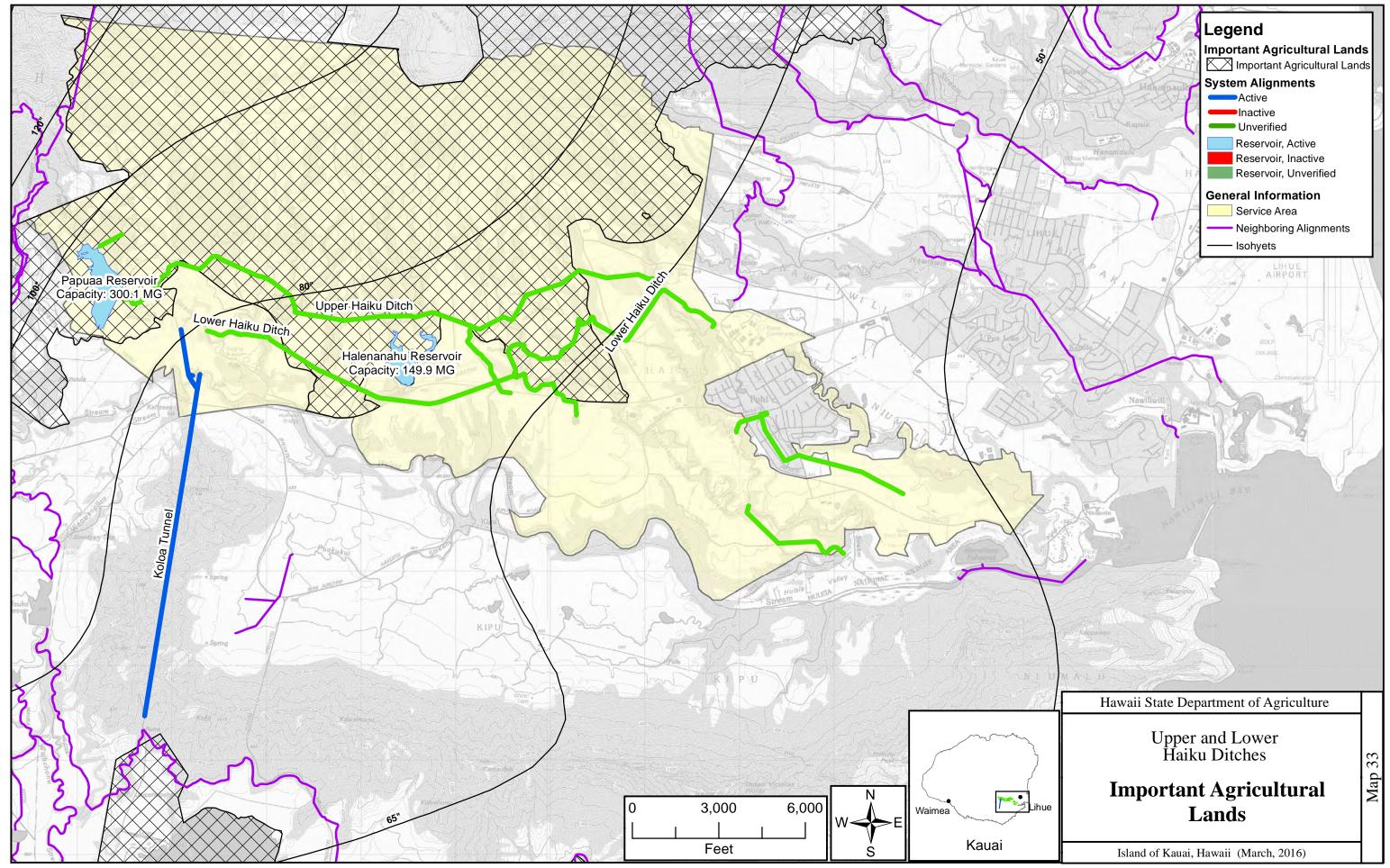
NAD 83, UTM Zone 4N

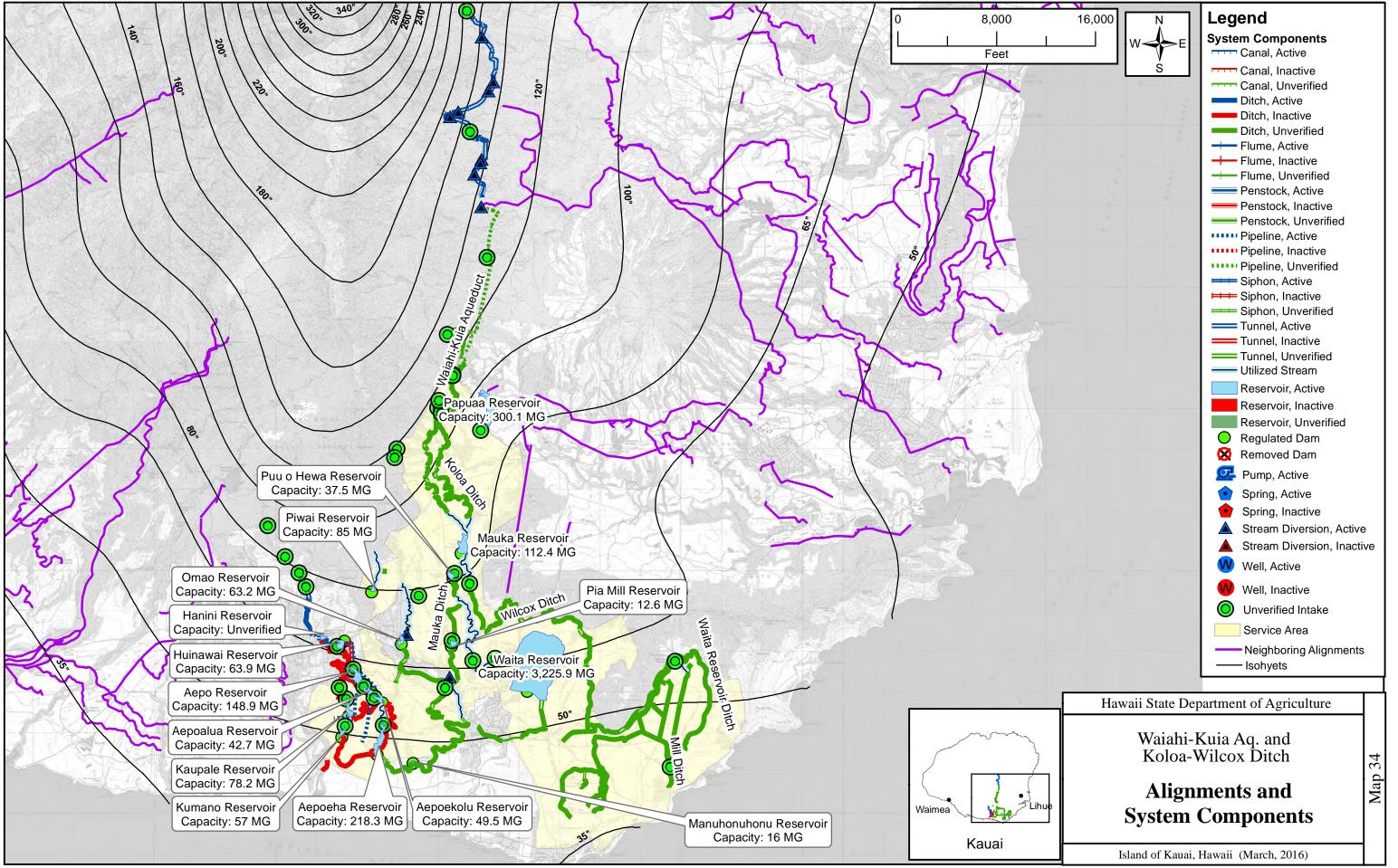


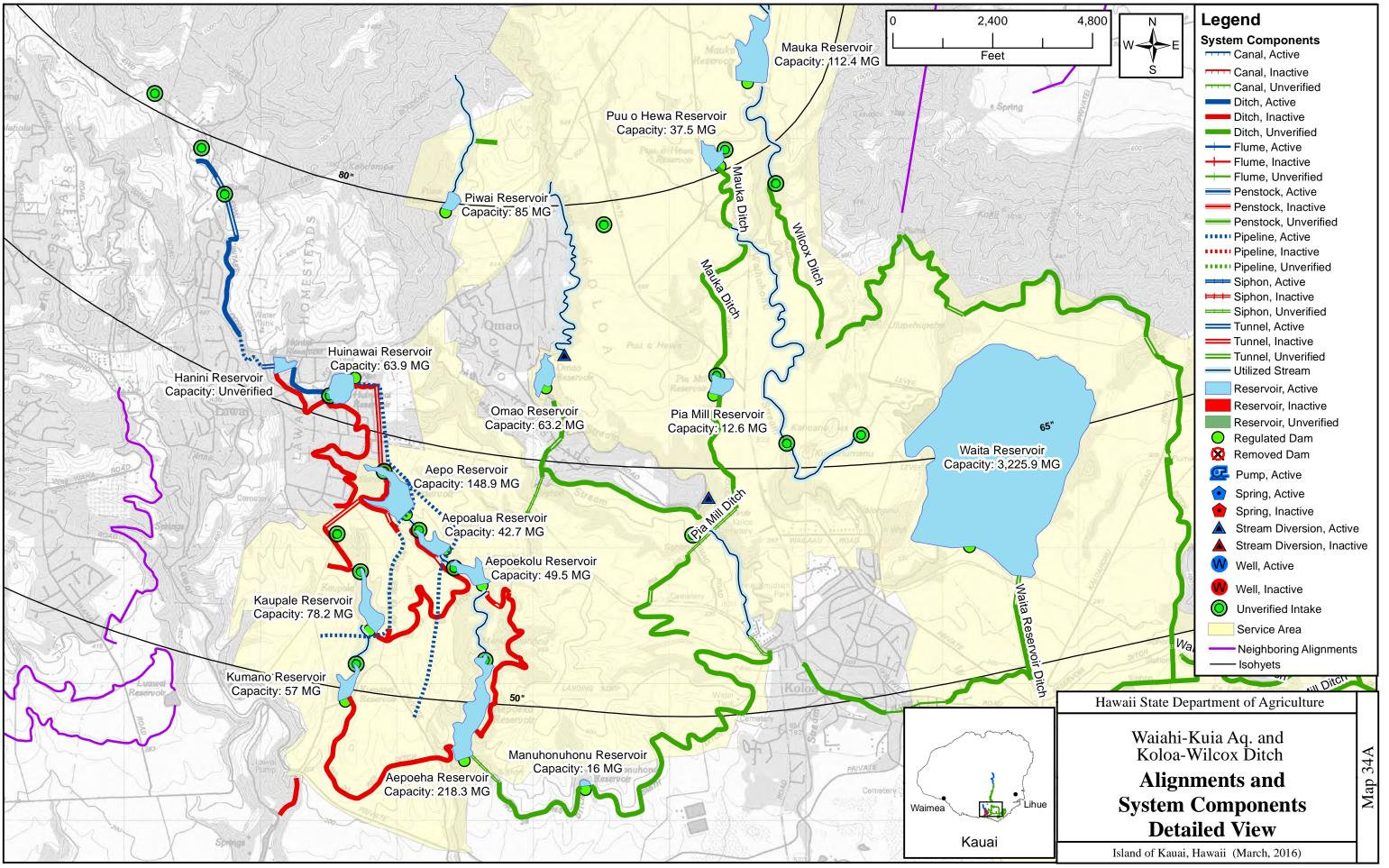


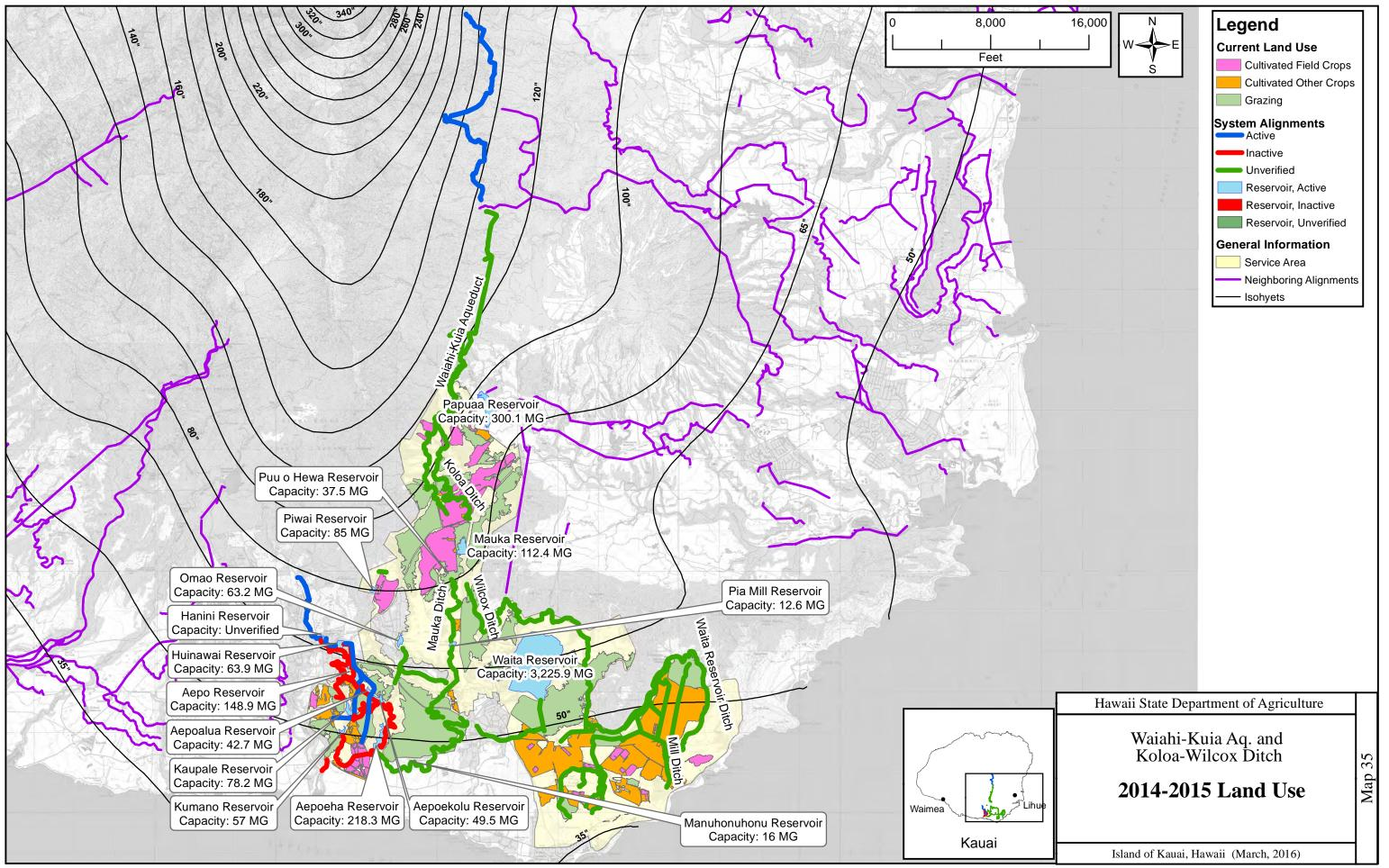




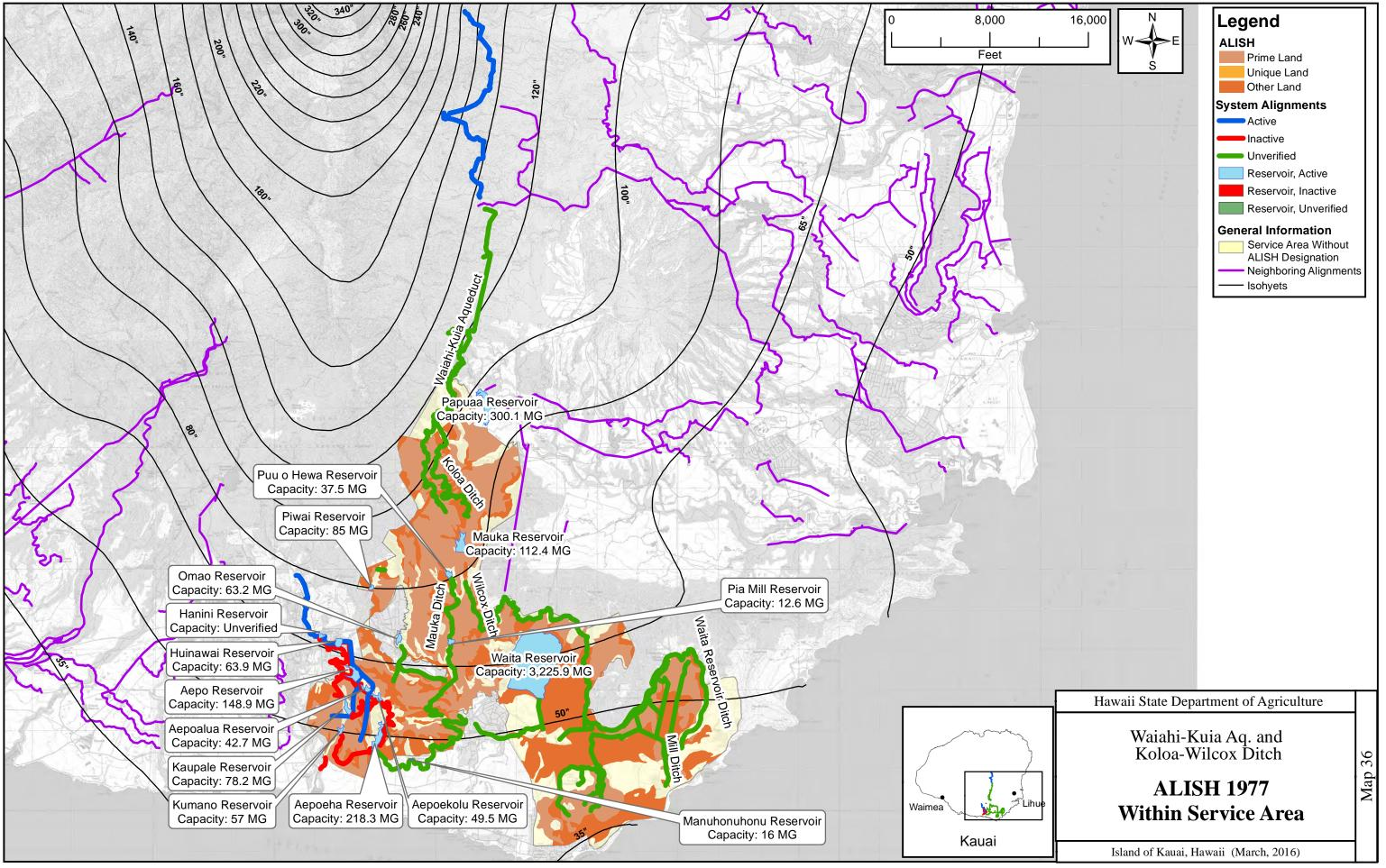


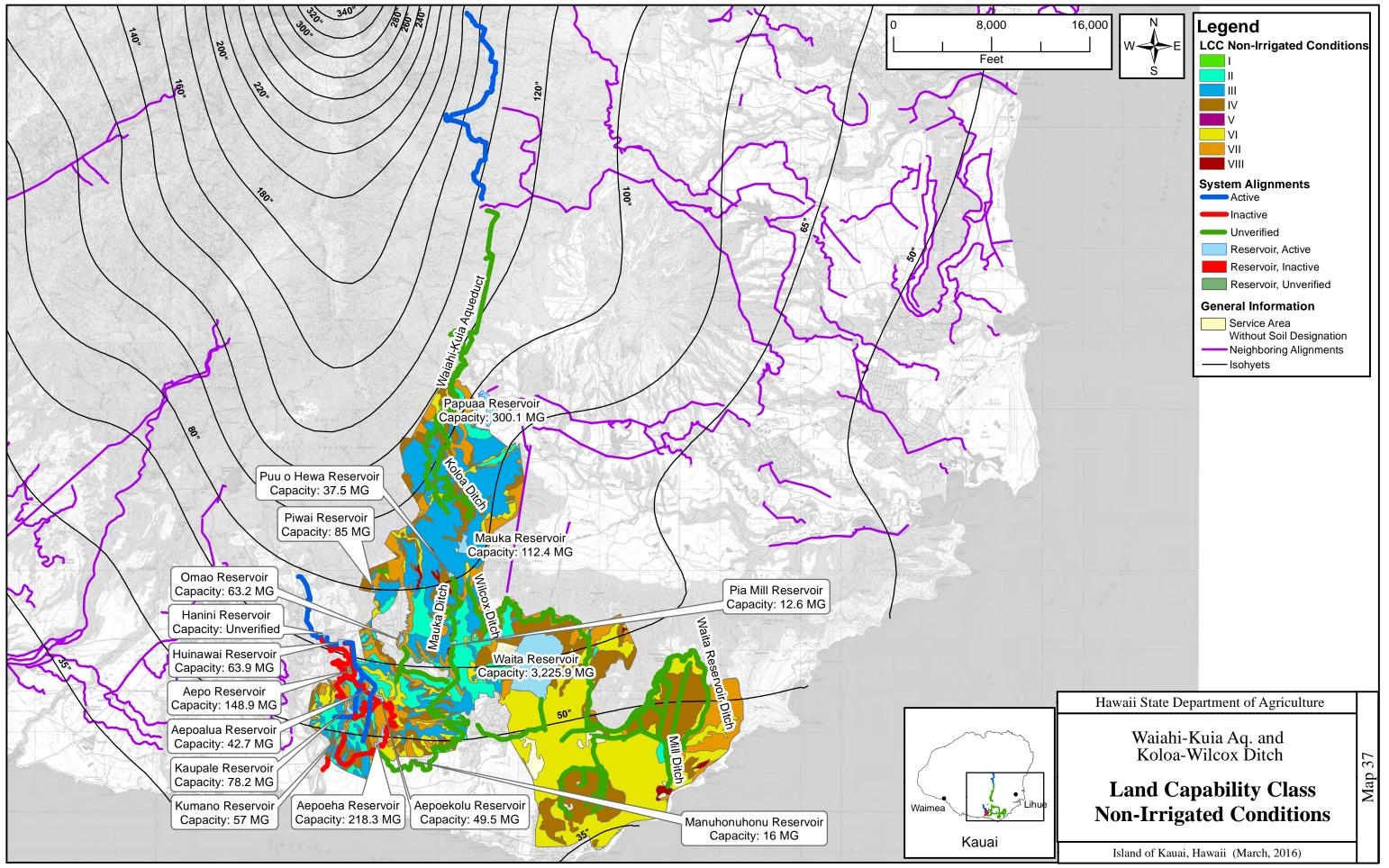


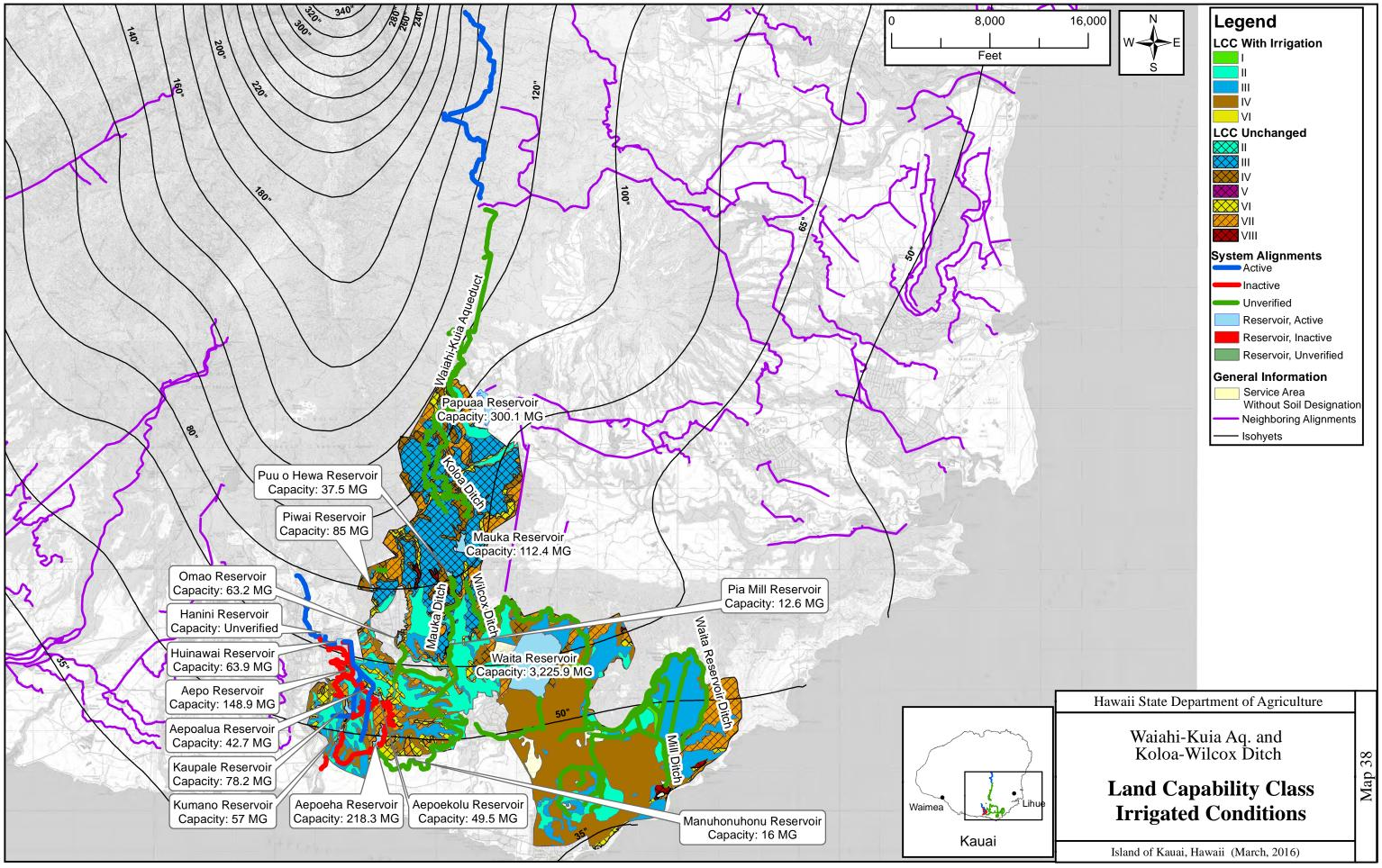




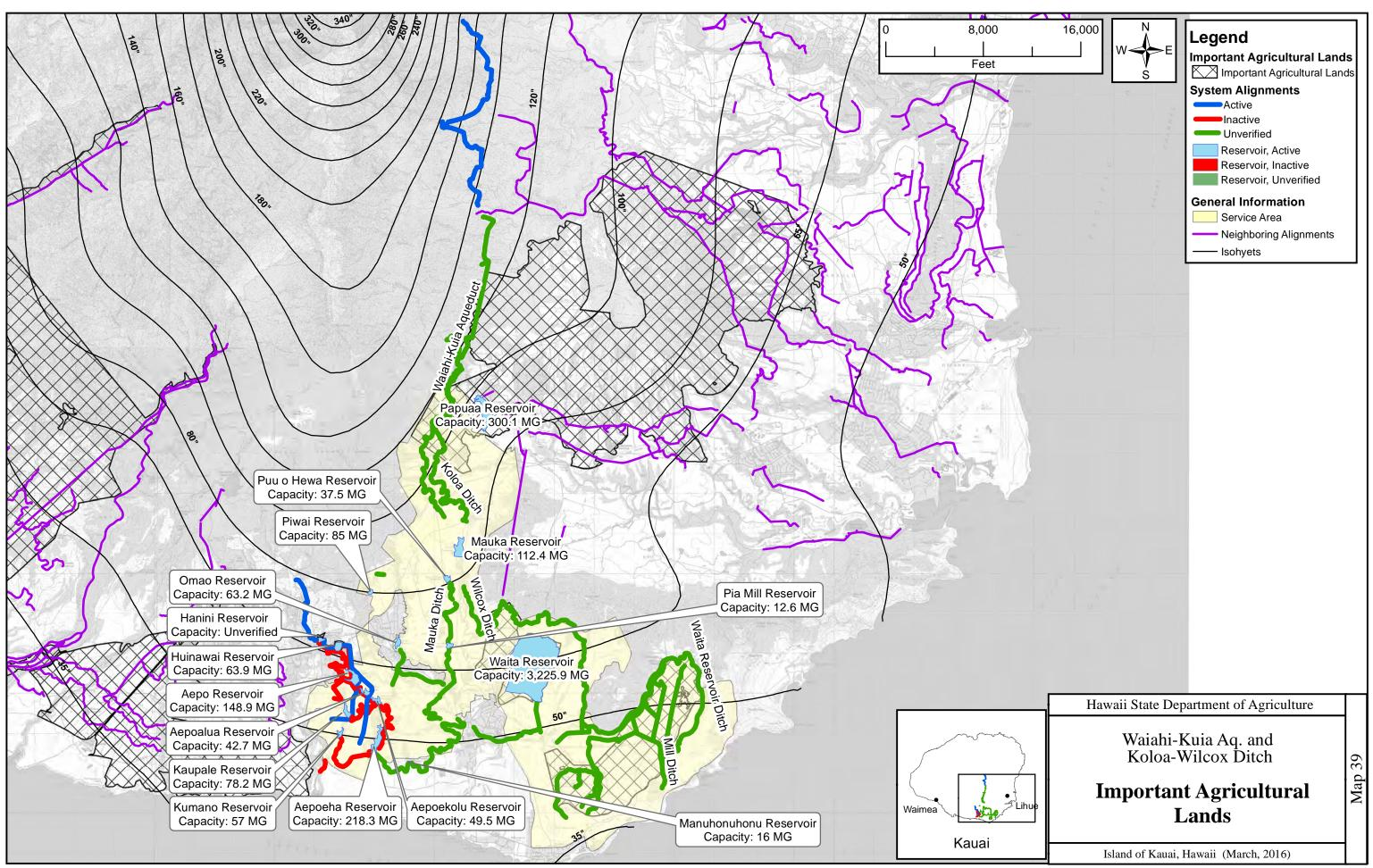
NAD 83, UTM Zone 4N







NAD 83, UTM Zone 4N



NAD 83, UTM Zone 4N

