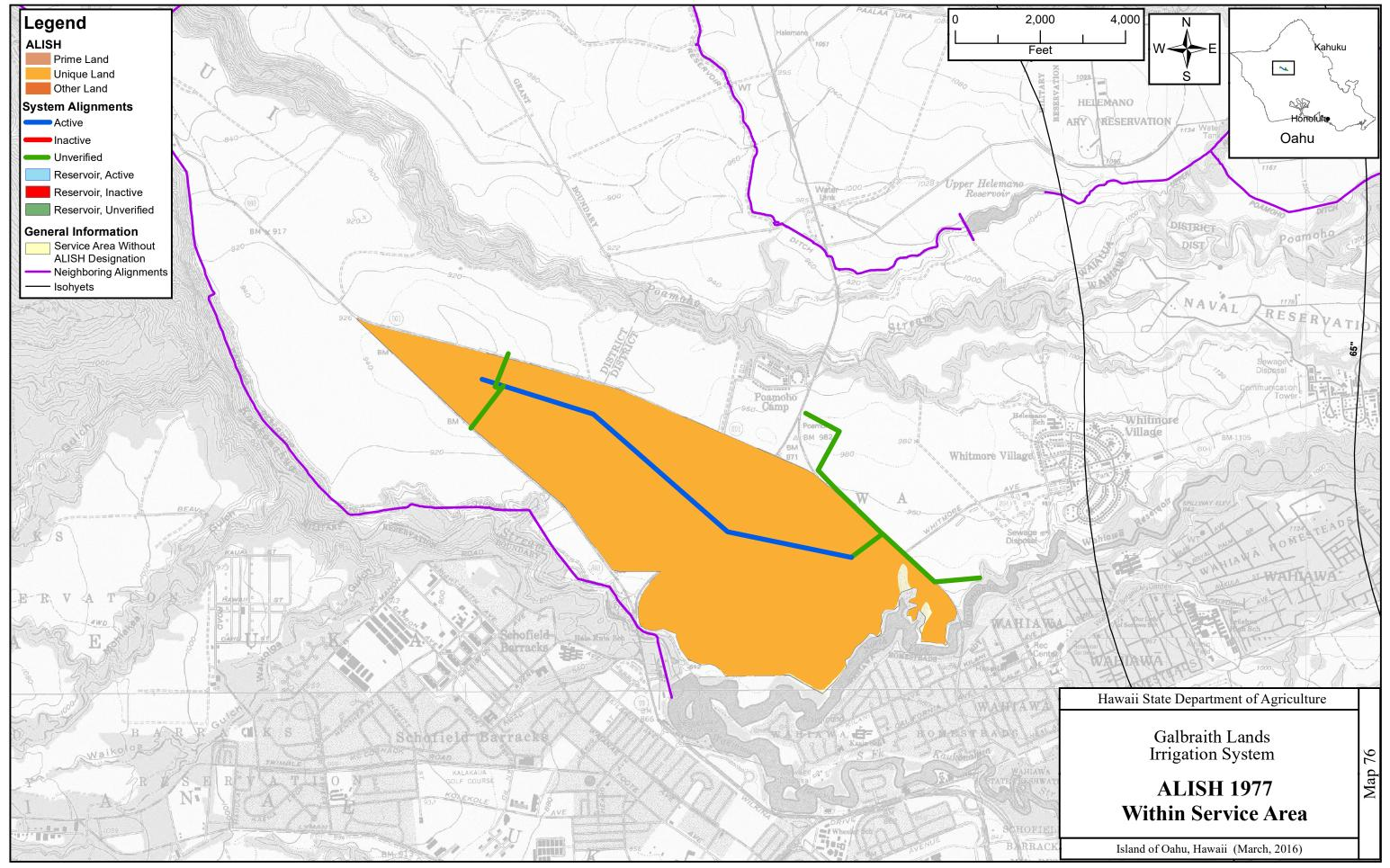
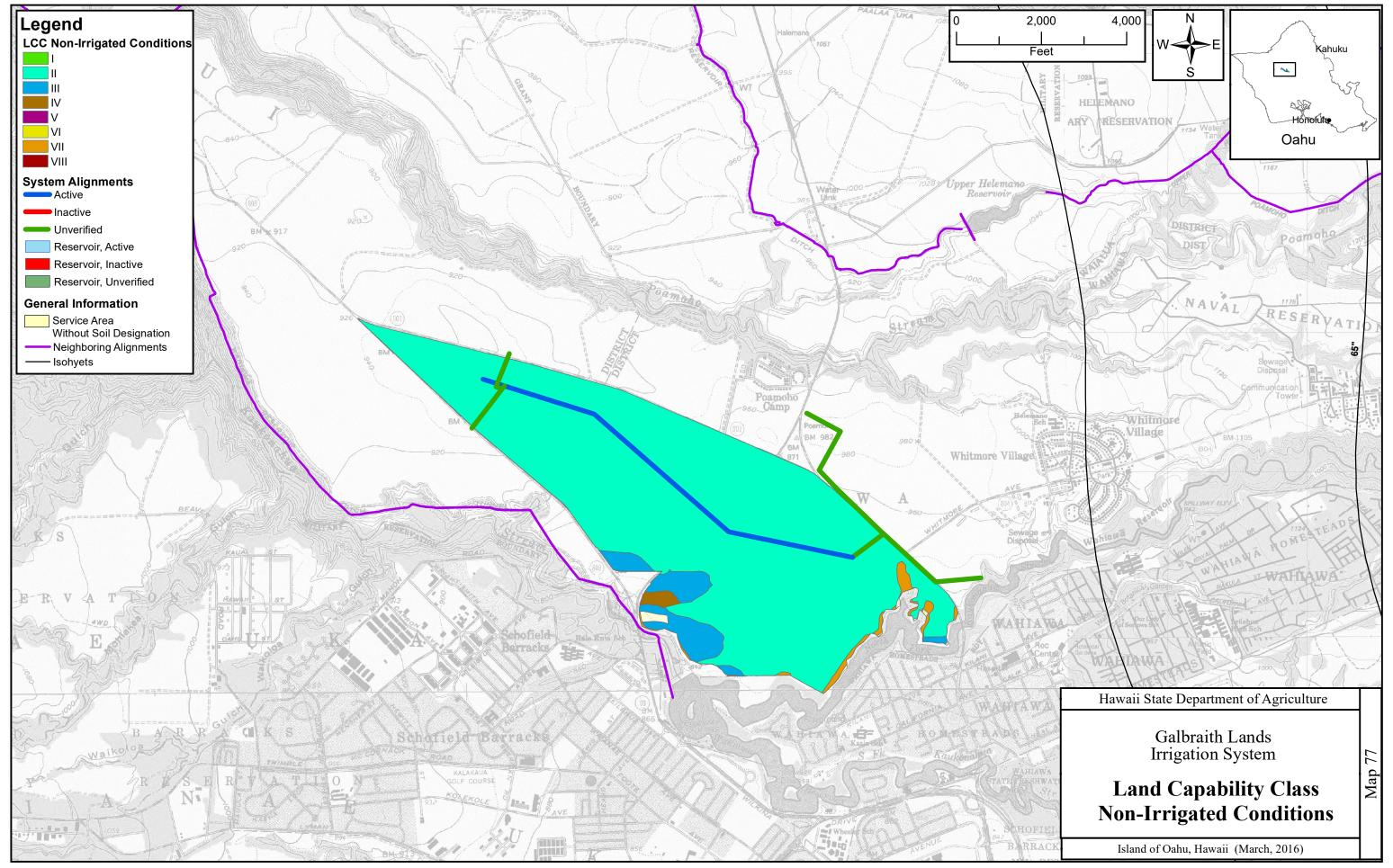
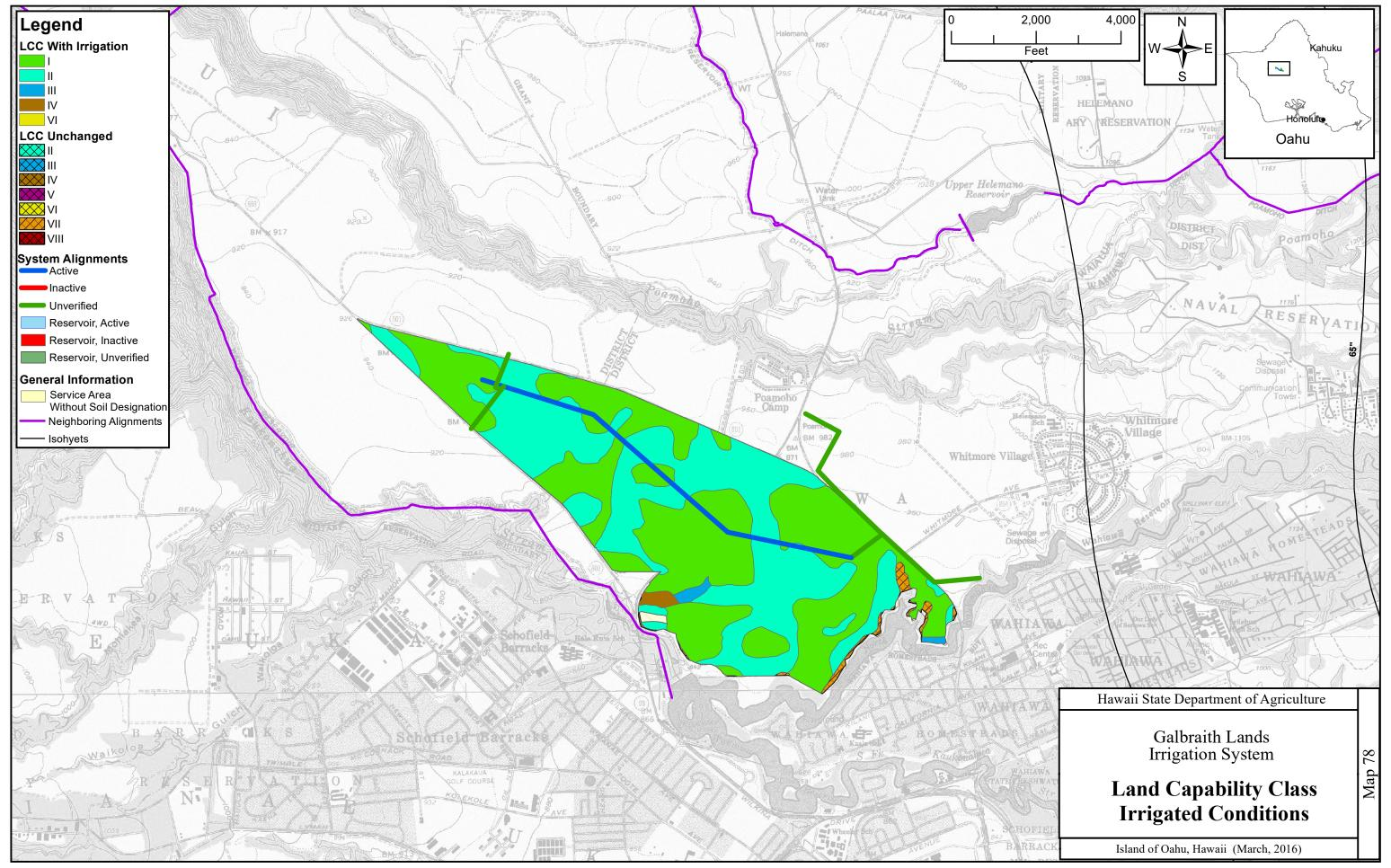


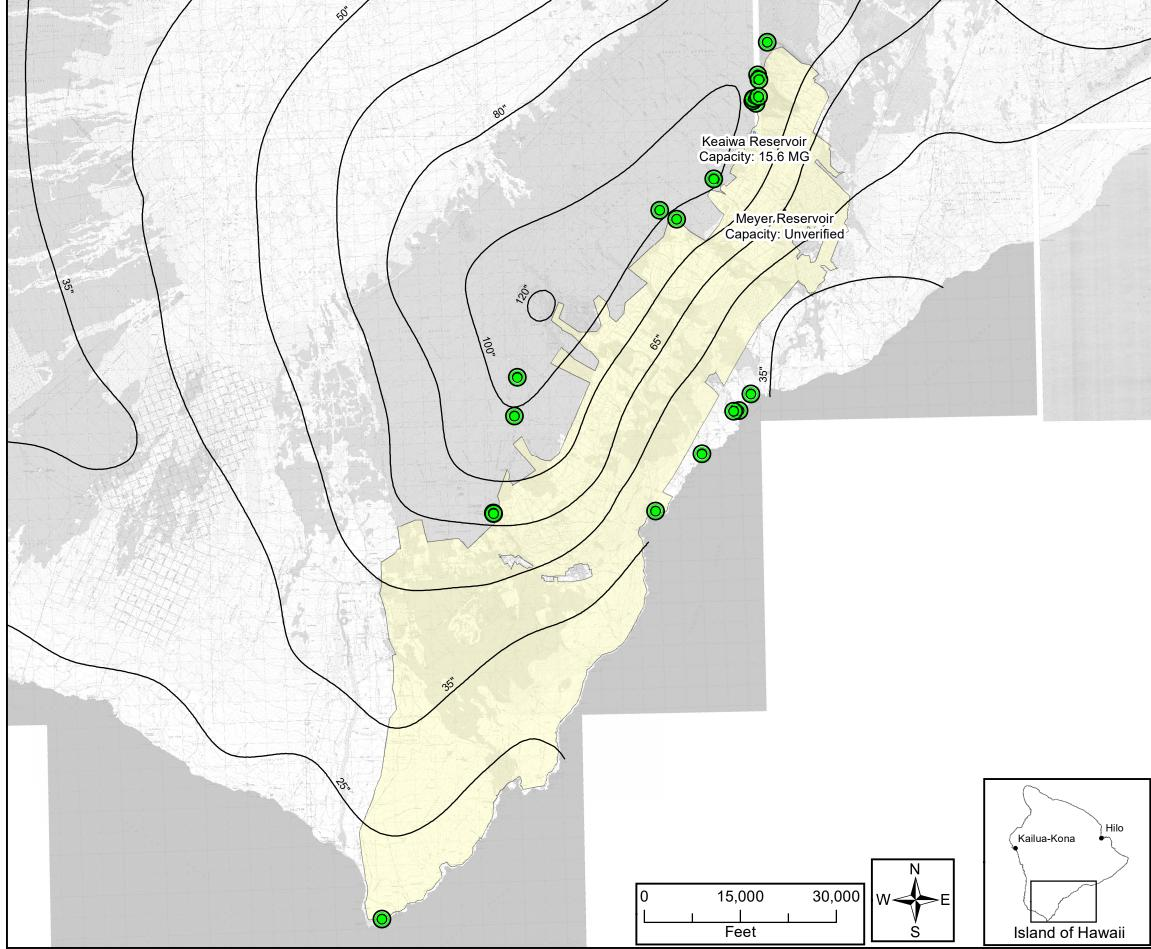
NAD 83, UTM Zone 4N



NAD 83, UTM Zone 4N



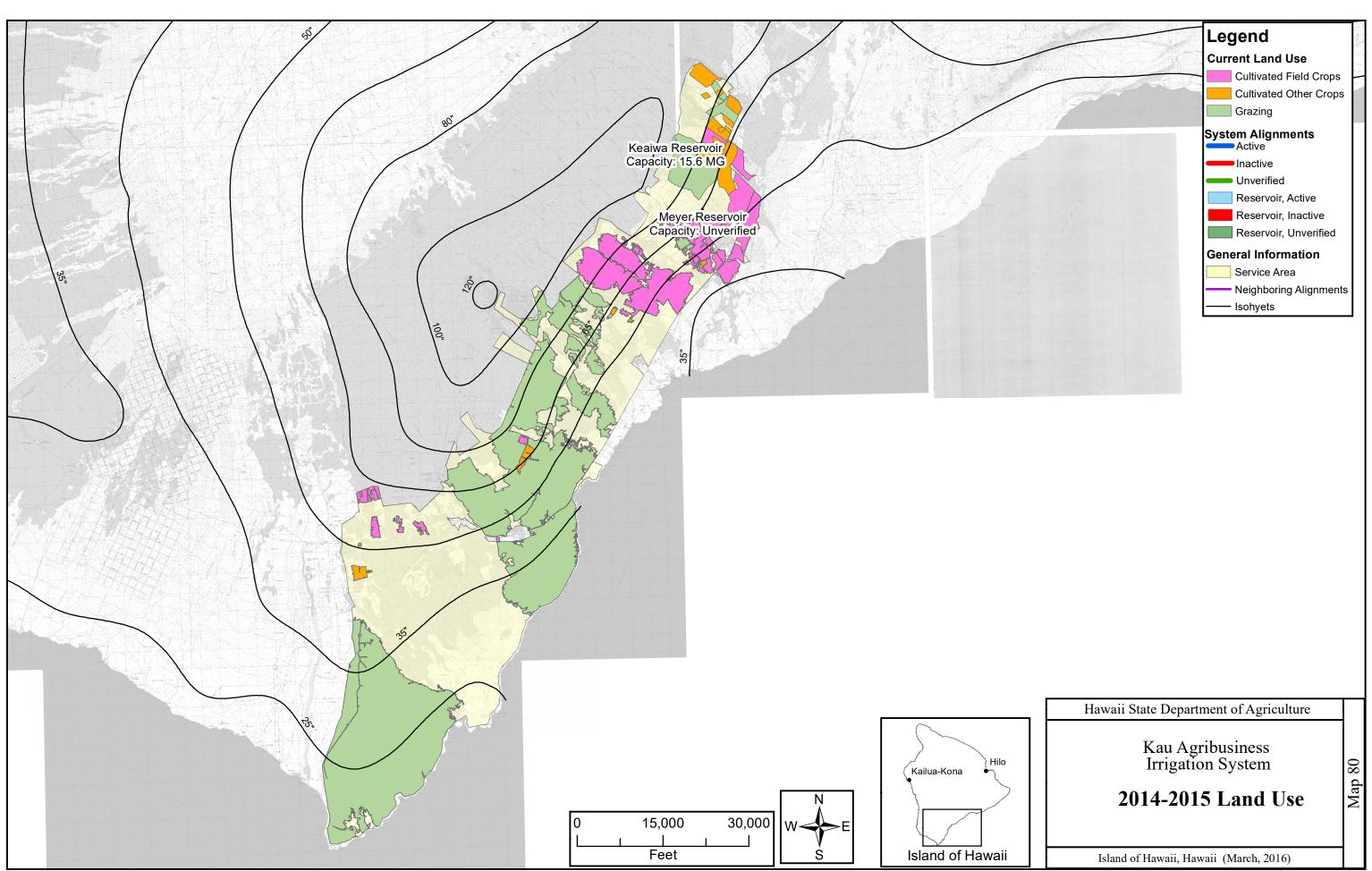




1 Contraction	Legend	
Contraction of the second seco	-	2
	System Components	2
	Canal, Active	
DR. Harris	Canal, Inactive	
A francisco access	Canal, Unverified	
	Ditch, Inactive	
	Ditch, Unverified	
	Flume, Active	
	Flume, Inactive	
	Flume, Unverified	
	Penstock, Active	
	Penstock, Inactive	
	Penstock, Unverified	
	•••••• Pipeline, Active	
	•••••• Pipeline, Inactive	
	Pipeline, Unverified	
	Siphon, Active	
	⊨+++ Siphon, Inactive	
	siphon, Unverified	
	Tunnel, Active	
	Tunnel, Inactive	
	Tunnel, Unverified	
	Utilized Stream	
	Reservoir, Active	
	Reservoir, Inactive	
	Reservoir, Unverified	
	Regulated Dam	
	🔀 Removed Dam	
	Rump, Active	
	Spring, Active	
	Spring, Inactive	
	Stream Diversion, Active	
	🔺 Stream Diversion, Inactiv	е
	Well, Active	
	Well, Inactive	
	Unverified Intake	
	Service Area	
	Neighboring Alignments	
	Isohyets	
	130119613	
Hawaii State De	epartment of Agriculture	
	-	
Кан	Agribusiness	
	gation System	6
11118	Sation System	5
	mmonts and	Map 79
I A119	nments and	\sim

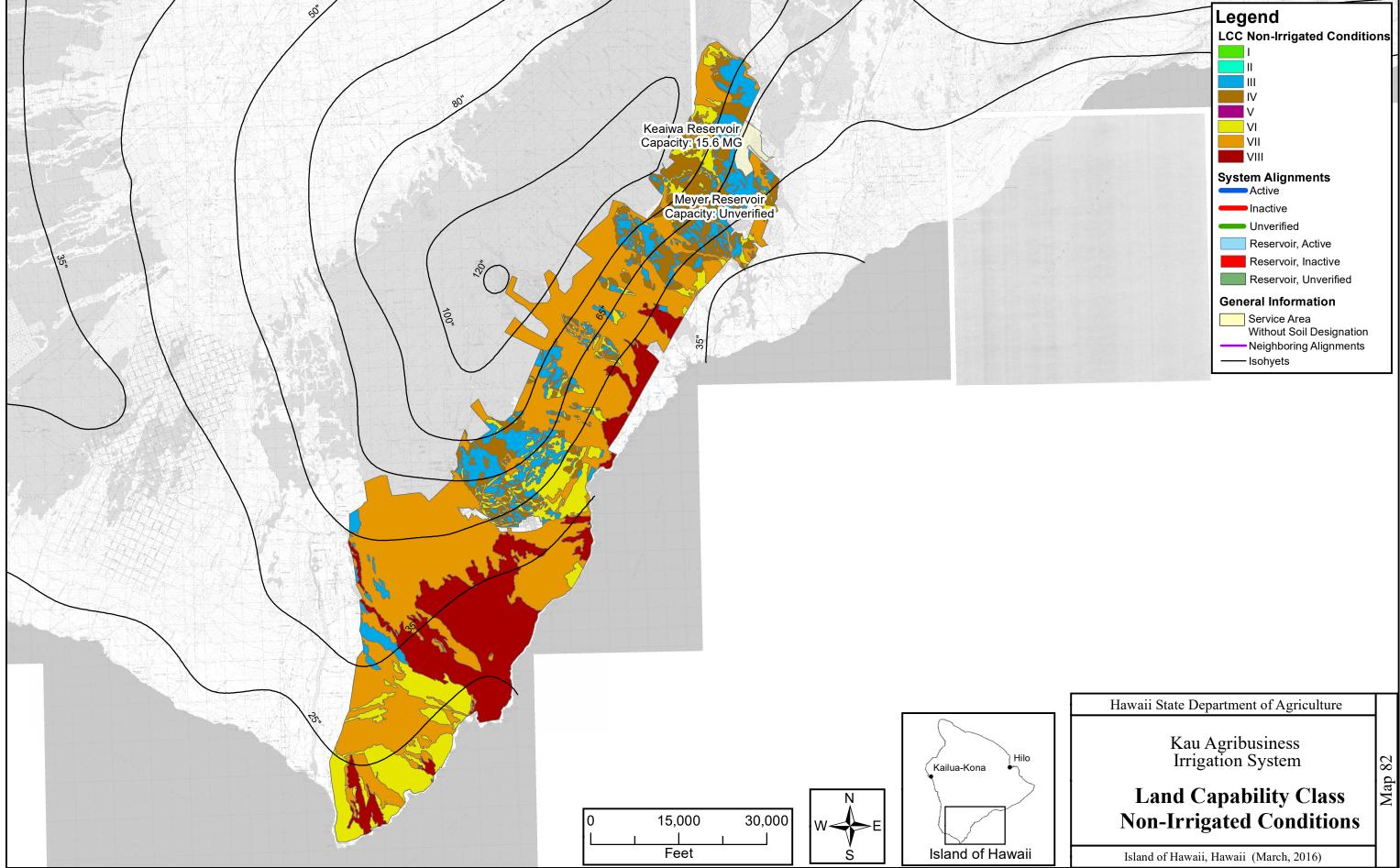
System Components

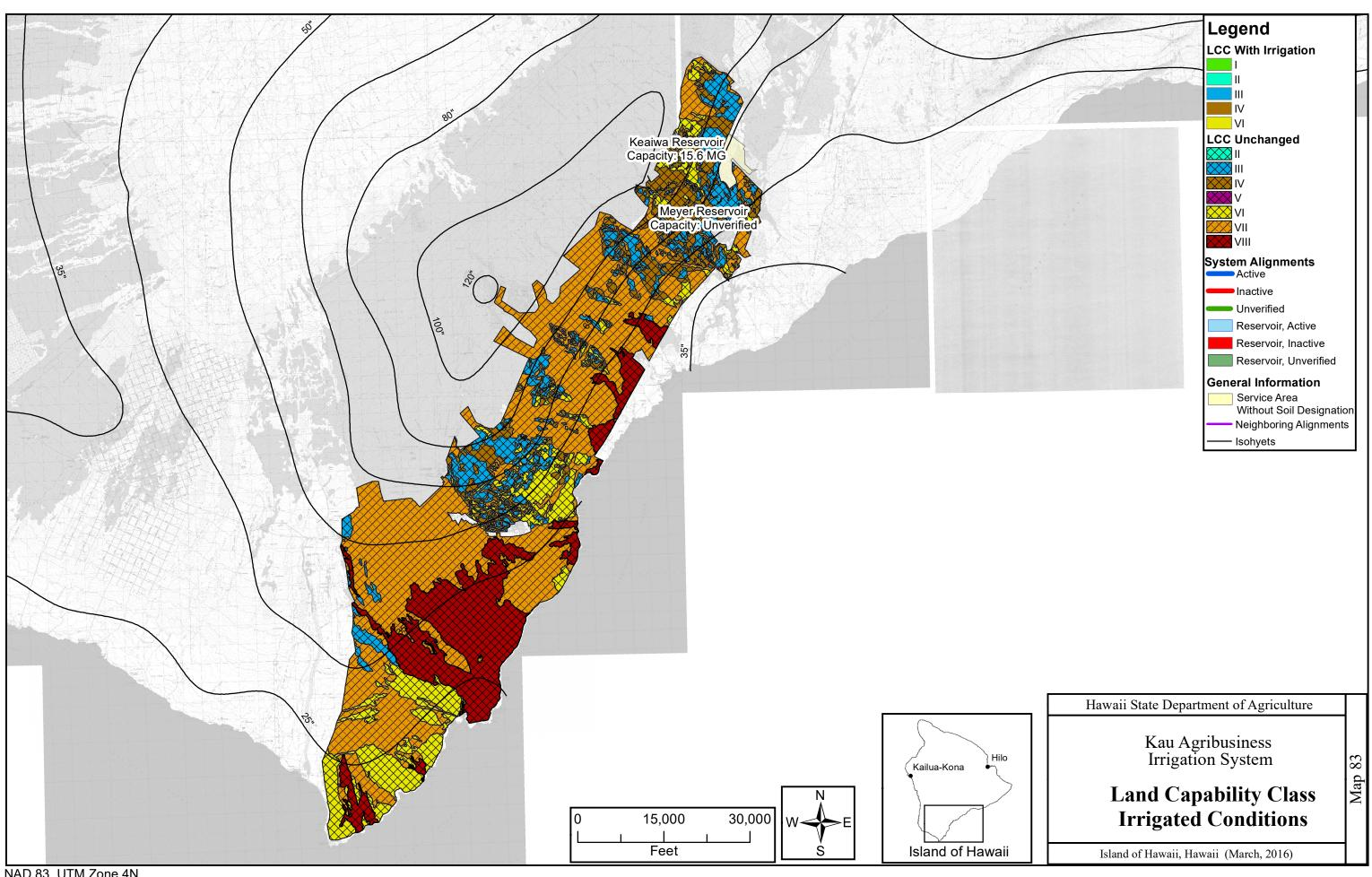
Island of Hawaii, Hawaii (March, 2016)

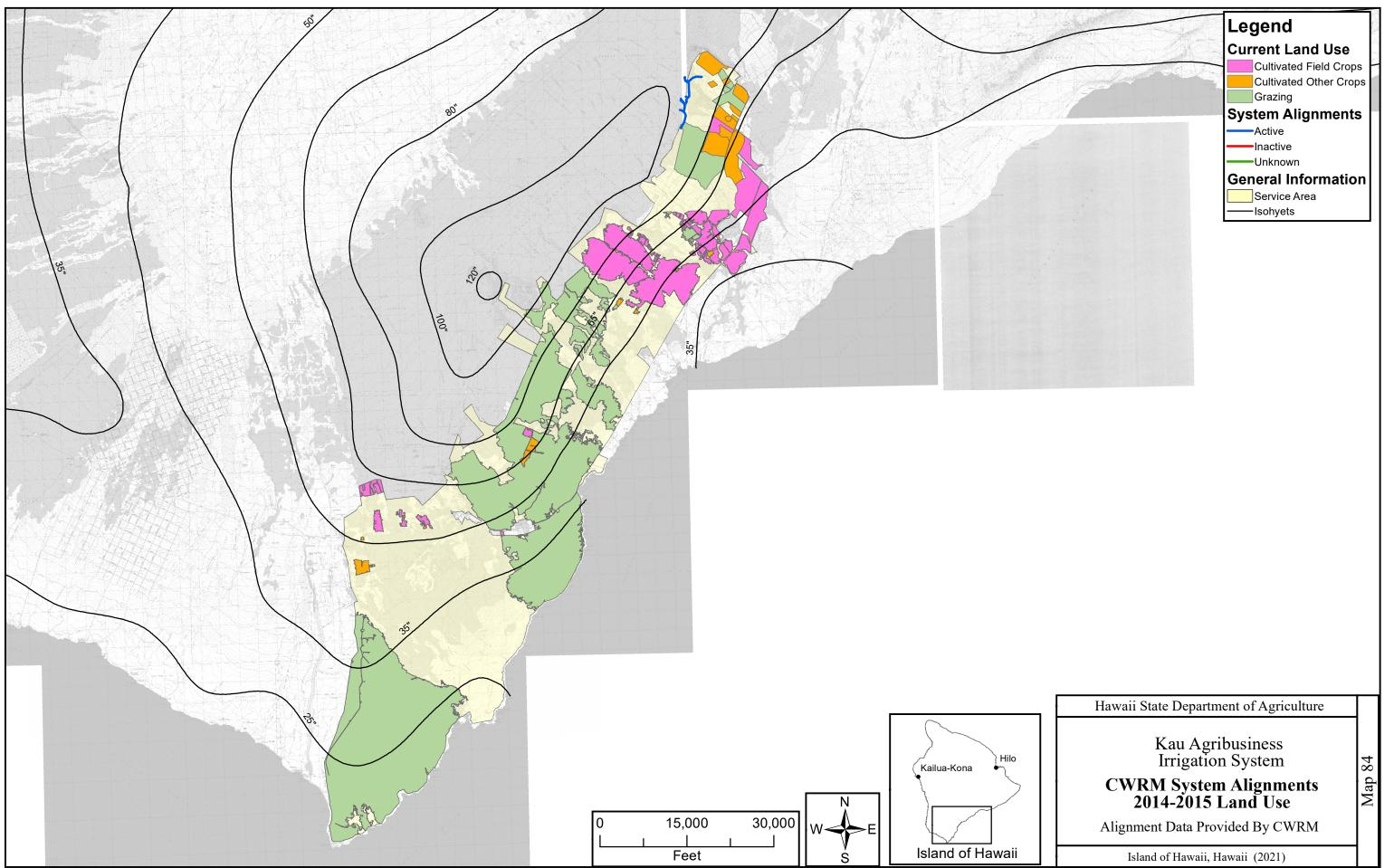


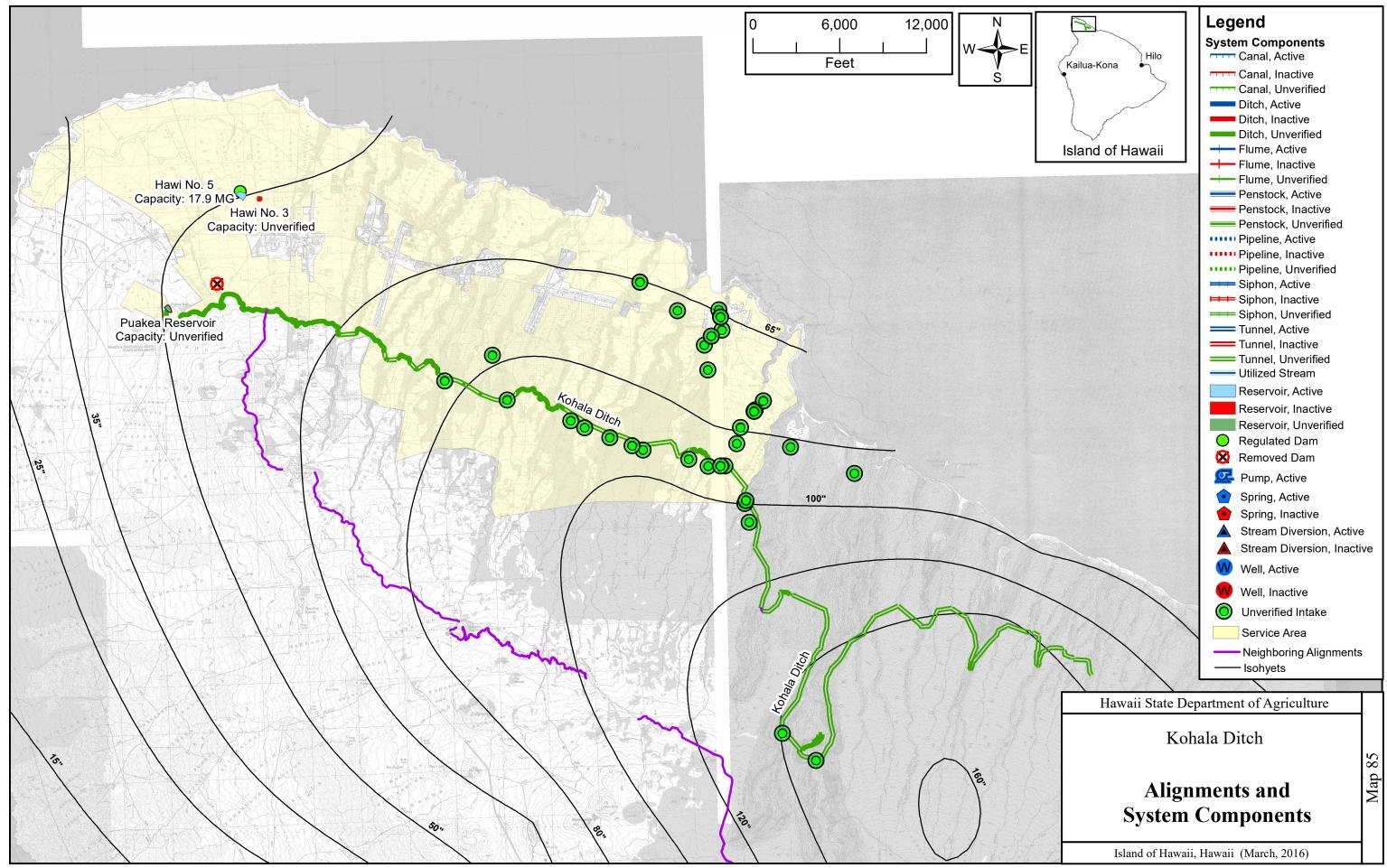
NAD 83, UTM Zone 4N

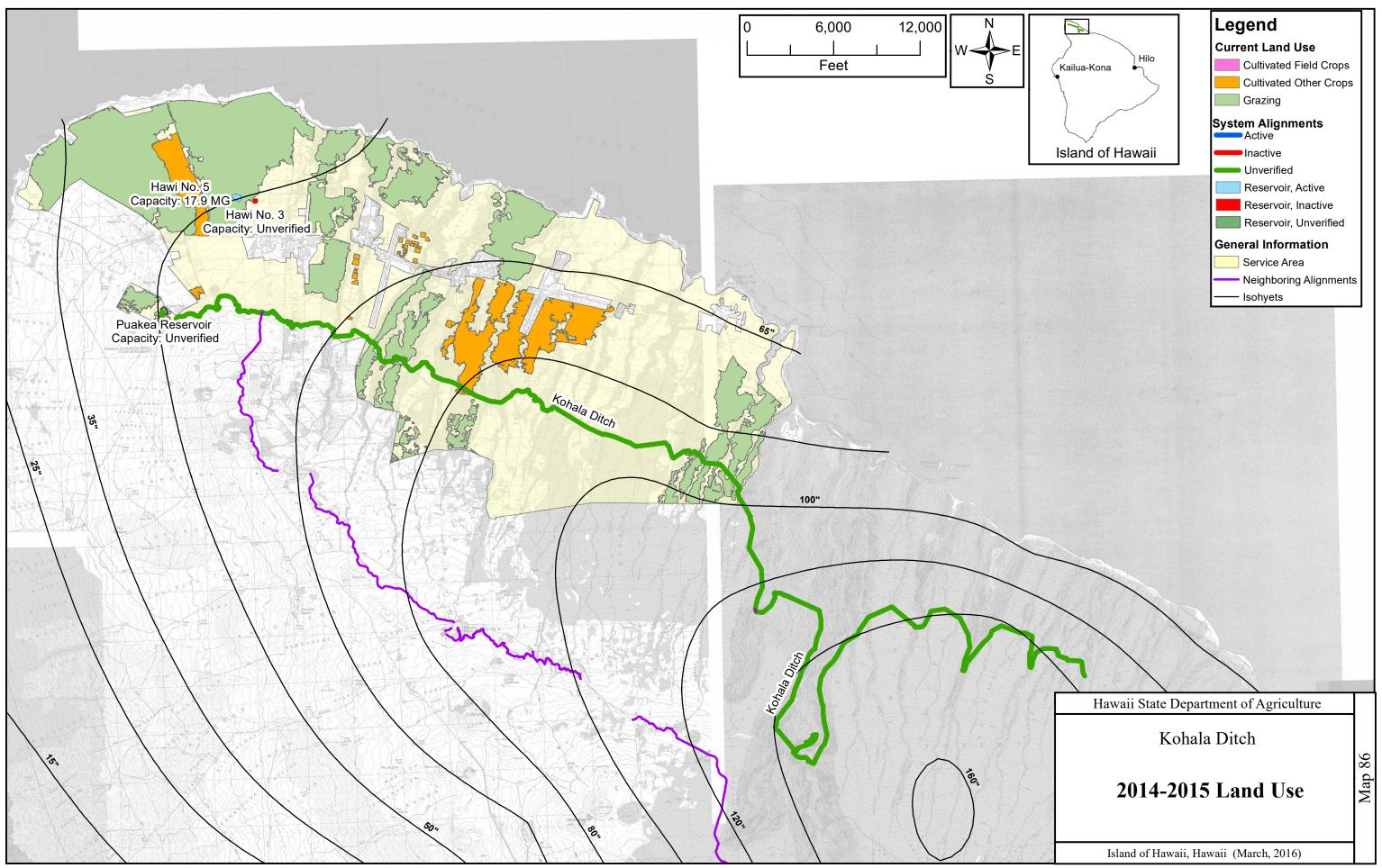


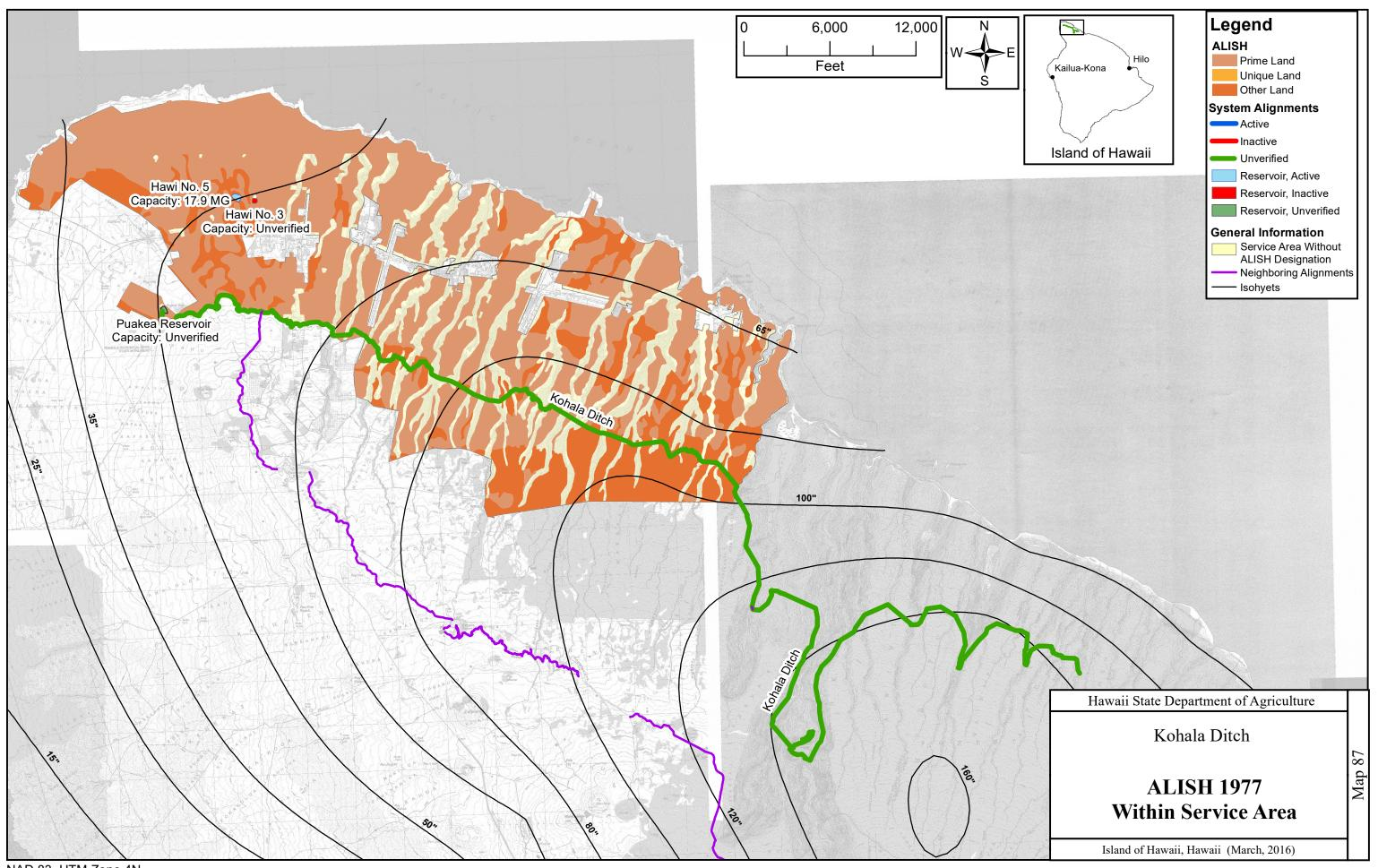


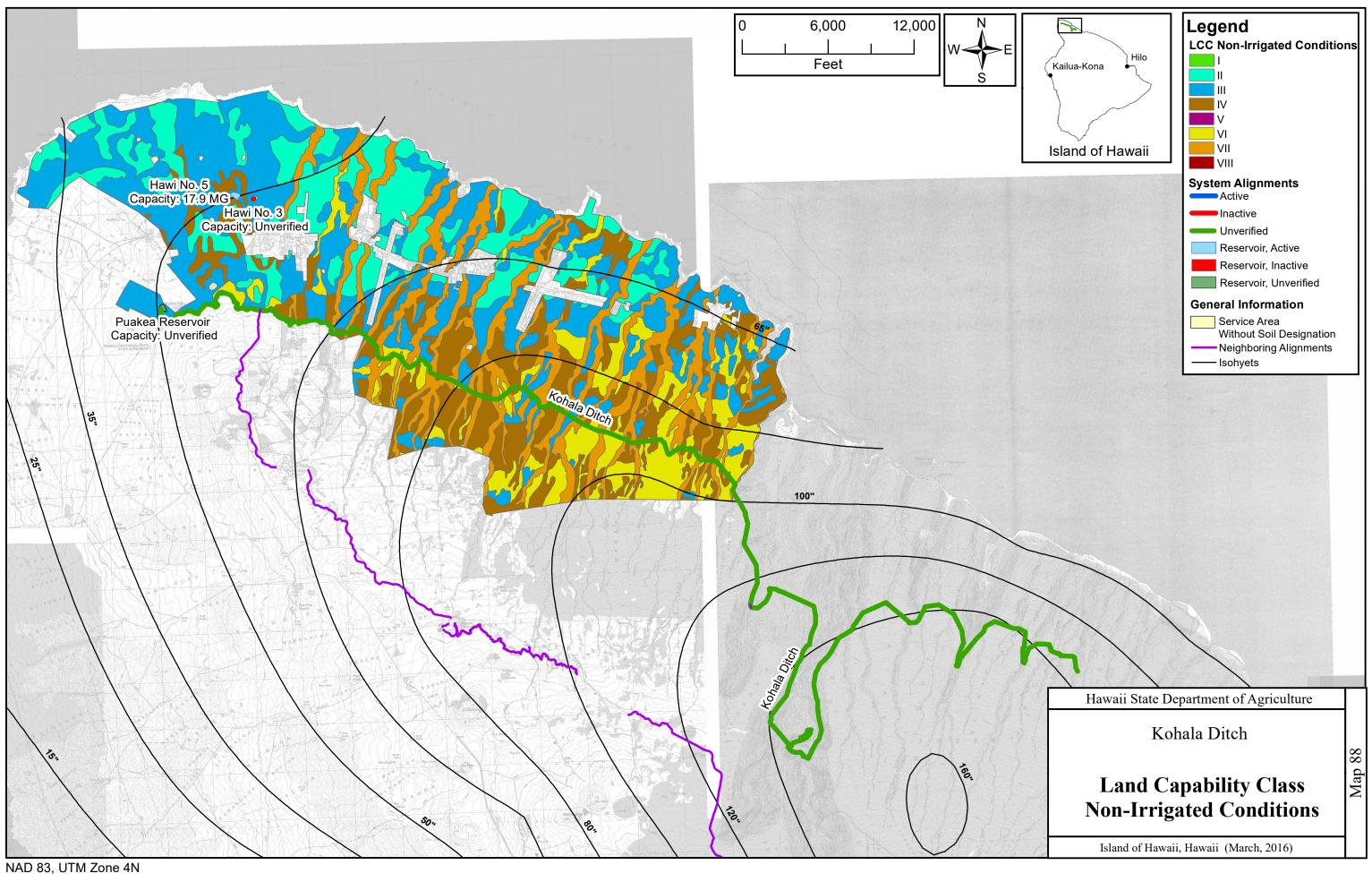


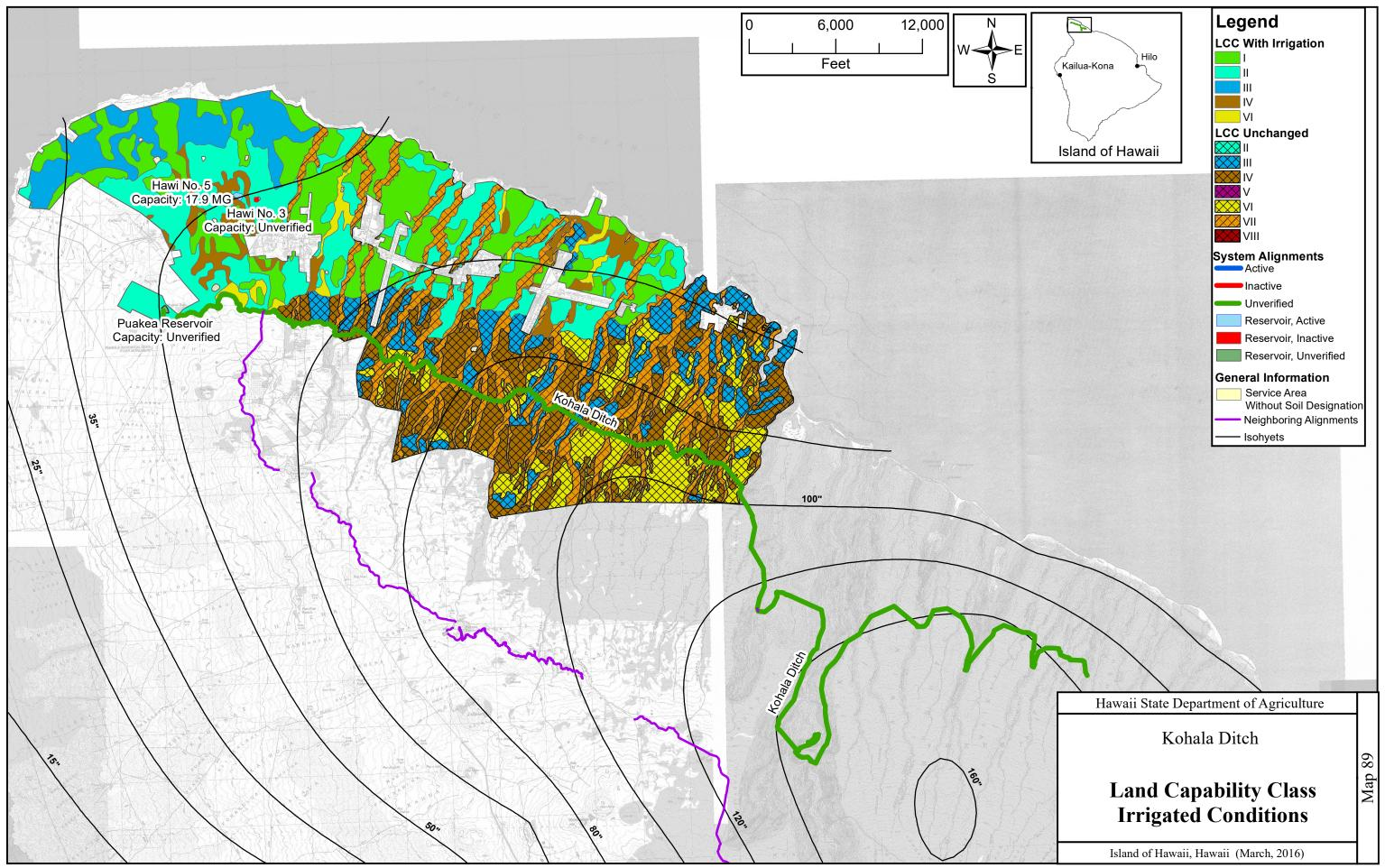












NAD 83, UTM Zone 4N

